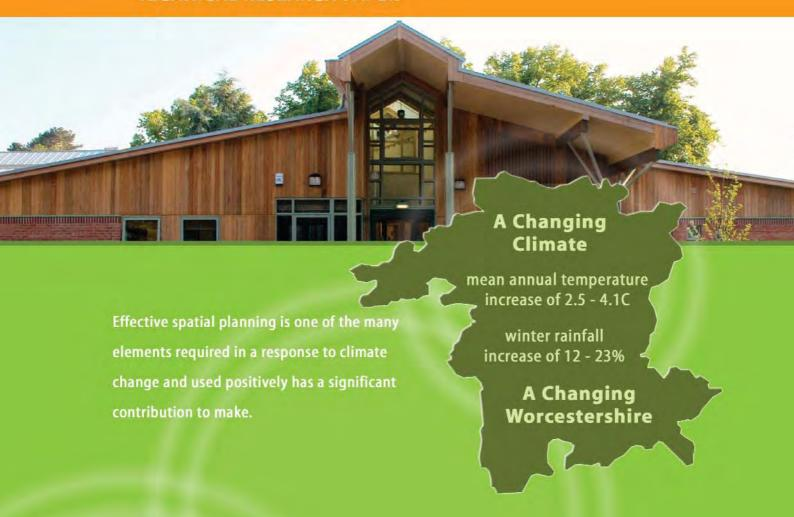
Planning for

Climate Change

in Worcestershire

TECHNICAL RESEARCH PAPER



Draft

May 2008





TECHNICAL RESEARCH PAPER

Planning for Climate Change in Worcestershire

Draft

May 2008



Contents

1.	Purpose	
	How has this been prepared?	
	Audience Scope and Status	
2.	Background	
3.	The Approach Towards Addressing Climate Change	4
4.	The Issues to Consider in Planning for Climate Change	5
5.	Local Evidence to Support Policies on Tackling Climate	
	Change Within Worcestershire	. 11
6.	Opportunities for a Way Forward	.14
7.	Menu of Adaptation and Mitigation Options and	
	Delivery Mechanisms	.15
8.	Monitoring and Further Work Required	. 20
Αp	ppendices	
1.	Consultees	22
2.	Policy and Further Advice	23
3.	Worcestershire's Climate	. 26
4.	Topics	. 30
5.	Maps of Areas at Risk of Subsidence, Outdoor Fires & Flooding	46
6.	Future Climate Modelling	48
7.	Climate Change Indicators	49
8	What is Carbon Zero?	50



1. Introduction

Purpose

To examine how circumstances have changed since adoption of Regional Planning Guidance in 2004, and review emerging good practice, identifying key issues and options within Worcestershire, at a strategic level¹, on mitigating and adapting to a changing climate, making recommendations on how policy can best serve the sub regional interests as part of the Regional Spatial Strategy review process and in preparation of Core Strategies and Community Strategies in order to contribute towards the governments aspiration of a 60 per cent reduction in CO2 levels by 2050.

How has this paper been prepared?

This paper has been prepared through a review and drawing together of the key policies, guidance, best practice and available evidence as it relates to Worcestershire. A consultation exercise has been undertaken with key stakeholders on the draft paper (see appendix 1).

Audience, Scope and Status

This is one of a series of technical briefing papers^{1a} prepared by Worcestershire County Council to assist the preparation of a response to the review of the Regional Spatial Strategy, Community Strategies and to assist in the preparation of Local Development Documents. The intended audiences for this paper are planning officers, the development industry, utility companies, the local strategic partnership members and anybody interested in how to plan for Climate Change within Worcestershire. Although the paper has benefited from scrutiny and consultation with stakeholders it is not a statutory document and holds the status of a research paper that provides evidence to inform the development of statutory documents such as Local Development Frameworks and Community Strategies. In drawing together the available evidence and key policies the paper intends to be a useful tool to policy makers but does not diminish the need for the reader to be alert to both existing and emerging evidence and policy upon climate change. To help the reader a suggested reading list of guidance and best practice is provided in appendix 2.

Detailed guidance such as relating to design issues, being left to a separate document.

Others either prepared or in preparation include
Planning for Renewable Energy and Planning for Water.

2. Background

The Greenhouse Effect is a natural process, allowing life as we know it to exist on earth. Human activities since the industrial revolution have led to increased accumulation of greenhouse gases. These gases have been released through the burning of fossil fuels like coal, oil and gas. Increasing amounts of greenhouse gases in the atmosphere will create a warmer planet which will alter weather patterns. Climate change is already being observed and due to the gases already emitted into the atmosphere further changes are inevitable. However it need not be inevitable that we should suffer from such changes if we take proactive actions. The extremity of change will depend on future levels of emissions of climate change gases. The effects of future climate change will mean more extreme weather events which in Worcestershire is likely to have the effect of more frequent and greater magnitude of the floods we experience. The UK CIP02 climate scenarios, based upon observations of UK climate trends since 1961, are set out in more detail in the appendix 3 but some key points are given below. Although not possible to single out particular events being caused by our changing climate here in Worcestershire we have in recent years come to experience quite regular extreme weather events particulary in the form of flooding but also drought like conditions (e.g. Easter 2007) which in turn has contributed to wild fires. Data on the changing climate is provided in annex 3 and the table opposite.

- Warming of the global climate system is unequivocal, with global average temperatures having risen by nearly 0.8c since the late 19th Century, and rising at about 0.2c/decade over the past 25 years
- It is very likely (90% probability) that manmade greenhouse gas emissions caused most of the observed temperature rise since the mid 20th century.
- Central England Temperature has risen by about a degree Celsius since the 1980's, with 2006 being the warmest on record. It is likely that there has been a significant influence from human activity on the recent warming.
- Predictions of summer precipitation in Worcestershire show some severe changes. By the 2020s, a decrease in rainfall over the whole County of 11-12% is predicted.
- By the 2080s the annual average temperature is expected to warm by between 2 - 5°C in Worcestershire, compared to the baseline of 4.9°C (1961-1990) average.

Source: The climate of the UK and recent trends, 2007 - (UKCIP)

The weight of scientific evidence is now such that climate change is a politically accepted phenomenon that requires urgent, if not radical, actions. There is also no doubt that addressing the challenges we face from climate change should be a key priority of planning. Indeed there is much that planning can do to make a positive difference. If there was any doubt as to planning's role Planning Policy Statement 1 dispels this:

Climate change is real and is happening now. The recent Stern Review, in assembling an overwhelming body of scientific evidence, makes it clear that human activity is changing the world's climate and, as these changes deepen and intensify, there will be profound and rising costs for global and national prosperity, people's health and the natural environment. Even with effective policies for reducing emissions in place, the world will still experience significant climate change over the coming decades from emissions of carbon dioxide and other greenhouse gases already released. Equally, the Review makes it plain that we can act to avoid the worst of these costs. It sets out how and demonstrates that the price of doing so is much less than doing nothing.

Effective spatial planning is one of the many elements required in a successful response to climate change. But used positively it has a significant contribution to make. Planning and Climate Change sets out how spatial planning, in providing for the new homes, jobs and infrastructure needed by communities, should help shape places with lower carbon emissions and resilient to the climate change now accepted as

inevitable. Spatial planning, regionally and locally, provides the framework for integrating new development with other programmes that influence the nature of places and how they function. This means that it has a central part to play in enabling local action and in creating an attractive environment for innovation and investment by the private sector. Where there is any difference in emphasis on climate change between the policies in this PPS and others in the national series, this is intentional and this PPS should take precedence².

The aforementioned Stern Review of 2007 commissioned by the then Chancellor of the Exchequer, reporting to both the Chancellor and to the Prime Minister sought to assess the evidence and build understanding of the economics of climate change. Stern concluded by advocating a 'no regrets solution' in the way we plan for our future.

"The evidence shows that ignoring climate change will eventually damage economic growth. Our actions over the coming few decades could create risks of major disruption to economic and social activity.....Tackling climate change is the pro growth strategy for the longer term.....The earlier effective action is taken, the less costly it will be. At the same time, given that climate change is happening, measures to help people adapt to it are essential. And the less mitigation we do now, the greater the difficult of continuing to adapt in future."

Planning and Climate Change: Supplement to Planning Policy Statement 1, page 1.

3. The Approach Towards Addressing Climate Change

The challenge of climate change will need to be addressed via a holistic approach that includes:

- Reducing/Mitigating emissions of greenhouse gases, in particular CO2, in line with national and regional targets;
- Adapting to the effects of climate change, particularly in those areas vulnerable to its effects, recognising that emissions into the climate already are having an effect i.e. designing in resilience to effects of climate change beyond that of the plan period and being prepared to revise plans and strategies as evidence as to the impacts of climate change becomes available;
- Taking action to understand the impacts and risks of climate change will improve resilience and reduce the cost of adapting to future changes in the climate.
- 4. Capitalizing on the opportunities presented by a changing climate
- Taking a precautionary approach (seeking a no regrets solution) towards climate change but not placing unnecessary burdens on the development industry;
- 6. Considering obstacles that may arise such as: a perceived uncertainty of climate change; and lack of consensus, awareness and political will; resource constraints, no easy answers; and public opposition to projects such as renewable energy schemes; as well as the need to bring about behavioral change.

The case examples cited in the evidence base in appendix 4 illustrates how some of these issues are being addressed and shows that significant progress is possible (with awareness and will!). The Regional Spatial Strategy and Local Development Framework should inform local strategies on addressing climate change including the sustainable community strategy acknowledging the challenges of climate change including the requirement to address both the causes, and minimize the impacts and costs of climate change, whilst also to provide a pro-growth framework for the longer term. Therefore climate change should be a material consideration in planning decisions.

Regional Spatial Strategies, Local Development Frameworks and Community Strategies will each need to develop differing scales of response to these challenges.

In the remainder of this paper these differences are identified and where possible a distinctive Worcestershire context is provided.

Note: A range of actions beyond the direct remit of the planning system to tackle climate change is identified in the County Climate Change Strategy.

4. Issues to consider in planning for Climate Change

Topics that have a particular climate change dimension and are of direct concern to Local Authorities and other stakeholders include infrastructure, economic development, energy (efficiency and generation), transport, water resources and quality, flood risk management, biodiversity and landscape, sustainable waste management, sustainable built environment and mineral extraction. More detail on these topics is provided in appendix 3.

1. Infrastructure - The Governments study of the Economics of Climate Change by Stern in 2006 stated that the costs of making new infrastructure and buildings more resilient to climate change in OECD countries could range from \$15 - 150 billion each year with

higher costs possible with the prospect of higher temperatures in the future. Much of this huge figure assumes the need to rebuild and repair infrastructure damaged direct or indirectly by climate. Repairs to the B4084 at Cropthorne in Worcestershire following flooding in the summer of 2007 cost the County Council approximately £500,000 and illustrates the potential cost of future extreme weather events. An Environment Agency report has identified 5,000 critical infrastructure sites across England that are at high risk of flooding (2007, Planning, 12 Oct). It is important therefore that infrastructure development is adaptable to future climate change scenarios.

Infrastructure	Weather Event			Effect on		
	Intense rainfall and flooding	Strong winds and storms	Drought, heat, fires and subsidence	Worcestershire		
Transport	Routes and bridges damaged /unusable. Landslides Increased demand for aggregate. Blocked drains.	Obstruction on rail and road routes.	Road and rail structures prone to contract, move, split or melt. Fire along rail routes.	Road closures i.e. Hylton Road Worcester. Subsidence on roads & railways i.e. Cropthorne & The Severn Valley Railway.		
Energy	Flooding of sub- stations. Exposure of cables.	Damage to power lines.	Air con increased demand pressures on supply of energy.	Damage to buildings. Toppling of power lines from subsidence.		
Water and sewage networks	Flooding and failure of water supply plants and sewerage stations and associated networks.	-	Network damaged by subsidence. Demand for new reservoirs.	Loss of water supply i.e. the Mythe Water Treatment Works. Pollution of watercourses. Flooding of property & businesses with sewage.		
Telecomm- unications	Loss of communication	Damage to equipment.	Toppling of overhead cables.	Loss of communications and reliability.		

Adapted from Planning Response to Climate Change, ODPM, 2004

The table above provides a basic summary of the ways in which County infrastructure may be affected by our changing climate. Maps of areas at risk from subsidence, fire and flooding are available at appendix 5.

2. Energy (efficiency and generation) - and reflects the largely rural nature of e.g. June/July 2007. Urban flooding environment is protected and

- 2. Energy (efficiency and generation) -The means of generation, and its consumption, has a critical role to play in achieving carbon reduction targets but primary consideration should be given to means of demand reduction and energy efficiency. With appropriate building design and choice of materials in construction, levels of efficiency can be greatly improved. With existing building stock representing by far the greatest proportion of total stock even by 2026 refurbishment of existing stock will be an even more vital priority. With regard to generation Worcestershire is starting at a very low baseline with no de-centralised energy schemes and just a few schemes which have integrated renewable energy as part of existing development e.g. Worcestershire County Council, County Hall offices which has heating provided by a woodfuel boiler. It will be a significant challenge to meet Government targets of increasing the proportion of electricity generated by renewable energy to 10% by 2010 and 20% by 2020. The role of the planning system in regard to addressing this challenge in Worcestershire is set out in the accompanying paper Planning for Renewable Energy in Worcestershire (March, 2008).
- 3. Transport Transportation accounts for roughly a third of Carbon Dioxide emissions in the County and nationally is the only sector where emissions have not reduced. Transport, but in particular road transport, is clearly a priority area for attention. Planning has a clear role to play in its allocation of land uses to help in reducing the need to travel and in ensuring good access to public transport provision. In Worcestershire 64.4% of people aged 16-74 used a car to get to work considerably more than the figure for England and Wales, which was 55%

- and reflects the largely rural nature of the County. Only 9.4% of people in Worcestershire walk to work whilst 1.6% uses the train and 3.4% use a bus/minibus/coach again lower than the figures for England and Wales at 4.1% and 7.4% respectively. Planning must look to promote sustainable transport choices for people and for moving freight, and reduce the need to travel, especially by car.
- 4. Water Resource & Quality Even within existing patterns of rainfall there is a pressing need to recognize the importance of limited availability of water and water quality. In parts of the County there is already limited capacity for further increases in sewage treatment because of the ecological and water quality issues associated with low water levels, which can be expected to be exacerbated by decreased rainfall, and hotter summers (which in turn will lead to greater demand for water!), as well as the requirements under the Water Framework Directive for water bodies to be at good ecological status by 2015. Likewise water supplies from groundwater sources, which account for 53% of the County's water supply. are at levels where demand is exceeding supply and may result in refusal of further abstraction licenses. This issue is addressed in detail within the Planning for Water Paper (February, 2008).
- 5. Flood Risk Management Flooding is a natural occurrence but one that can be expected to increase in frequency and magnitude with our changing climate. Within Worcestershire we have become very aware, over a long history, of the impacts of flooding but in recent years we have come to experience flooding and its negative impacts not just when, or even where, we would perhaps expect, as in winter months, but now also summer months

e.g. June/July 2007. Urban flooding from surface water is of increasing concern, not least as its locations are currently difficult to predict. It is sobering to note that 'approximately 10% of the land area of Worcestershire is at risk of flooding (about 167km2) with over 9,146 properties at risk of flooding approximately 4% of the total number of properties, 38% of the 9,146 properties being at significant risk3. Areas of the County considered at risk of fluvial flooding are shown on the Environment Agency flood zone maps. The location of future development is an important factor in reducing future risk both directly (e.g. from rivers) and indirectly (e.g. from increasing of hard surface areas leading to surface run off to other areas). Whilst not being able to stop flooding we can manage the risk. For example through safeguarding land as areas for water storage in the form of flood detention reservoirs and marshlands along water courses or through storage within SUDS schemes as part of development. Further advice on flooding can be found within the Planning for Water Paper (February 2008).

Biodiversity and Landscape -Worcestershire has 115 Sites of

Special Scientific Interest 2 of which also have protection under the EC Habitats Directive. Nineteen distinct habitats and twenty species have been identified within the County on basis of their threatened status or because they represent important national strongholds occuring within Worcestershire, or both. Within the County there has also been identified 23 different types of landscape. The special qualities of the Worcestershire landscape has resulted in two national landscape designations (the Malvern Hills, and, the Cotswolds Area of Outstanding Natural Beauty). It is essential therefore that the quality of the Worcestershire natural

enhanced. Climate change does however bring threats to such an objective. Research by Defra has highlighted the sensitivity of UK Biodiversity Action Plan (BAP) habitats to climate change and in Worcestershire may include increased risk of fire to heathlands, vulerability of hedgerow trees such as Beech to drought and the impacts of both winter flood events and low summer river flows on Salmonid breeding habitats. More knowledge of the impacts of climate change on species is needed but it is likely that there will at least be the need to maintain habitats connectivity and enable species to adapt to new habitats through dispersal and to plan biodiversity on a whole ecosystem approach and avoid further habitat fragmentation. The inventory of land use and habitat mapping prepared by the County Council will prove very useful in helping to re-establish connected habitats. It should also be noted that Worcestershire is at the northern limits of some species distribution. The natural environment may also have a role to play in the mitigation of climate change. Carbon dioxide is stored in the woody living matter of trees and vegetation such as trunks and stems (leaves also absorb carbon as they grow but release as part of respiration and when they fall and decompose). These potential 'carbon sinks' may play a role in capturing carbon from the atmosphere but this should only be seen as a short term option as the effect is only beneficial as the trees and vegetation grow because once they mature they become carbon neutral as growth is balanced by decay (Royal Forestry Society/Woodland Trust4).

Environment Agency comments January 2008.

The Woodland Trust - http://www.woodland-trust.org.uk/campaigns/index.htm



7. Sustainable Waste Management Greenhouse gases such as methane (65%) and carbon dioxide (35%) are emitted from biodegradable waste as it decomposes. The most important of these is methane, which although being second to carbon dioxide in volume of emissions is 23 times more potent than carbon dioxide in terms of global warming potential. Turning to an effect of climate change; temperature changes will affect the biological processes of waste management e.g. composting and landfill. It may also lead to increased numbers of vermin and pests such as flies as well as odours, which will require innovative solutions from building layout and design and in the ways we collect, store and treat waste.

8. Sustainable Built and Historic Environment

Buildings overall contribute nearly 50 per cent of UK carbon dioxide emissions, and energy consumption specifically in households contributes 27 per cent (Energy savingtrust.org.uk). A buildings energy efficiency is determined by a number of factors but chief amongst these are the issues of design and the materials used in construction. In tackling climate change it is imperative that all new buildings are designed to high-energy efficiency standards as well as having regard to issues of their energy source, collection of waste, accessibility of their locations to essential services and green infrastructure. This is particularly important given that the Regional Spatial Strategy (Jan 08) is proposing approximately 36,600 more homes to be built in the County by 2026. Climate sensitive design will need to be holistic in its approach e.g. adapting to cooling yet not creating energy demands through use of air conditioning. A WWF study cited in Friends of the Earth report into

Planning and Climate Change (May 2006) compared the impact of building 200,000 homes at different building standards and found that:

EcoHomes very good standard would produce a 32 per cent reduction in CO2 emissions, a 39 per cent saving in water use and up to a 25 per cent in reduction in household waste sent to landfill, compared to current building regulations.

Note: EcoHomes was a former rating system for sustainable construction. The Code For Sustainable Homes is now the adopted national sustainability standard, which has 6 levels, for new homes (mandatory for public funded homes). Eco home 'very good' standard is equivalent to Code for Sustainable Homes level 3. In December 2006, the Government issued a consultation document on moving towards 'zero carbon development' within ten years, i.e. by 2016. In July 2007, the Government published a policy statement which confirms this ambition together with the progressive tightening of the energy efficiency building regulations - by 25 per cent in 2010 and by 44 per cent in 2013 - up to the zero carbon target in 2016 (Energy Saving trust.org.uk) further details are available in appendix 8.

At least 75% of existing properties are still expected to be in use in 2050, the year by which government hopes to have cut carbon emissions by 60% from 1990 levels. To deliver a 60% reduction in carbon emissions the existing housing stock will clearly need to be retrofitted to improve standards of energy efficiency and reduce water consumption and cut the amount of waste going to landfill (Sustainable Development Commission, taken from BBC website 21st July 2006).

The opportunities to reduce the emissions from existing stock through Local Development Document and planning decisions is limited. However the recent introduction of permitted development rights for the installation of micro renewables may promote the retro fitting of existing properties. Planning authorities may also consider seeking developer contributions to enable local off setting schemes to provide grants and incentives for people to invest in energy efficiency and renewable energy measures for existing stock ⁵.

Being resilient to the impacts of a changing climate will also need to become a requirement of future building design. This will include the ability to withstand and adapt to floods, storms (including strong gusts/winds) and heat. In addition buildings will need to be designed to accommodate water saving devices and be water efficient as well as sourcing renewable forms of energy on site. As changes to the climate become more pronounced buildings will need to demonstrate that the entire life of the building has been designed to be flexible to adapt to a changing climate.

Without action to mitigate and adapt to the impacts of climate change serious impacts and disruption will be caused to the historic environment. Whilst recognising the need to improve the resilience of historic buildings and landscapes to climate change the potential detrimental impacts of such measures should be taken into account and draw upon the advice of partner organisations such as English Heritage.

Direct impacts on the historic environment will include extremes of wetting and drying that heighten the risk of ground subsidence and accelerate decay of stonework and pose a threat to historic buildings. The map at appendix 5 identifies areas at risk of subsidence in Worcestershire. More frequent intense rainfall and flooding may cause increased erosion of archaeological sites and damage to buildings and settlements.

Adaptation responses will also need to be considered. New flood defences particularly in historic towns can cause major archaeological damage along historic waterfronts and may impair the character of historic quaysides and waterside buildings ⁶.

9. Minerals

There are also a number of climate change issues relating to minerals planning. These include mitigation in terms of the energy used in extraction and processing and emissions from transport of minerals. However it is more likely that adaptation will be of most significance with two major factors being:

- The levels of water consumption utilised in the extraction process when set against a context of water shortages and changing water tables. Contrasting with potential problems of flooding of works and the need to pump the water away from the working.
- Restoration of mineral sites will bring potentially significant opportunities in the way we plan for climate change. For example exhausted workings may prove to be valuable areas for floodwater storage or locations for habitat creation to re-connect fragmented habitat as part of wider green infrastructure.

Technical Research Paper

For an example see Uttlesford District Council SPD - Energy Efficiency and Renewable Energy - Adopted October 2007.

English Heritage - http://www.englishheritage.org.uk/upload/pdf/Climate_Change_and_the_Historic_Environment_2008.pdf

ISSUES 10 CONSIDER **Planning** for Climate Change

in Worcestershire



10. Tourism and the Economy

Industry and commerce contributed 30% of the County carbon emissions in 2005 (see appendix 3). Climate change will create economic development opportunities and constraints. New opportunities will arise from warmer drier summers e.g. longer growing seasons in rural areas and benefits to tourism. Economic opportunities will arise in environmental technologies and rural diversification for the growing of biofuels. Agriculture may also be affected by restrictions on water extraction in summer months and conversely by heavy rainfall or flooding in winter months. Tourism will also benefit from warmer, drier summers due to increased demand for leisure and outdoor activities. Increased tourism will increase pressure on transport infrastructure and on water demand.

11. Health and Well Being

In planning for climate change it is vital that the cross cutting nature of climate change and the impacts on the health and well being of the counties residents are recognised and integrated into policies. The potential impacts of future climate change on people's health may include heat exhaustion as a result of rising temperatures or incidents of injury or loss of life due to flood events as demonstrated in the summer of 2007. Planning for health and emergency infrastructure should therefore assess the potential risks to infrastructure and ensure that mitigation and adaptation measures are fully incorporated into infrastructure. Measures to mitigate and adapt to future climate change such as the provision of sustainable transport, green infrastructure and energy efficiency measures can also help to address health inequalities.

12. Carbon off setting

Off setting is a way of compensating for the emissions produced with an equivalent carbon dioxide saving. Carbon off setting involves calculating your emissions and then purchasing 'credits' from emission reduction projects. These projects prevent or remove an equivalent amount of carbon dioxide elsewhere. Off setting is not a cure for climate change; the most effective way to combat climate change is to reduce emissions. There may however be some exceptional situations where carbon neutrality may not be achievable and carbon off setting may be a viable alternative. The creation of a carbon off setting fund can help to reduce emissions by cutting energy use, producing renewable energy or through the creation of local community tree planting scheme. The government is currently in the process of developing a code of practice for off setting schemes7.

5. Local evidence to support policies on tackling climate change within Worcestershire

The box below summarises just some of the evidence currently available to support the drafting of climate sensitive planning policies. A more comprehensive source of evidence is included in appendix 3 to this paper. The generic and national effects of climate change are well documented and so are not documented here links are available in Appendix 2 (see UKCIP[®] and the Tyndall Centre for Climate Change⁹). Instead a snapshot

of the anticipated local effects and vulnerable locations, communities, infrastructure and ecosystems are detailed as currently understood. This section is largely sourced from the work undertaken in Sept 2004 as part of the County Climate Change Strategy (the reader is referred to Worcestershire Climate Change Impact Study www.worcestershire.gov.uk/sustainability).

Headline evidence

Temperatures

- The annual mean temperature is likely to increase by between 2.5-4.1°C. Most of the warming is expected to be in the summer with maximum summer temperatures expected to be between 3.6° and 6.1°C warmer by the 2080s.
- Warmer summer temperatures are likely to cause overheating of buildings with an associated increase in demand for mechanical air conditioning.
- Warmer summer temperatures will cause problems for working conditions for staff and customers, especially those working outside.

Rainfall

- Predicted increases in short intense periods of rainfall will cause more problems inundating drainage and sewer systems causing flash flooding and it is very difficult to predict where these events will happen.
- Winter precipitation may increase by between 12%-23% by the 2080s.
- Worcestershire already experiences frequent severe flooding however higher winter precipitation is likely to lead to increases in flood frequency and the length of the flood season.
- Summer precipitation may decrease by between 29%-50% by the 2080s.
- Lower summer rainfall and higher temperatures are likely to cause the incidence of fires to increase in Worcestershire; the most vulnerable locations include the Wyre Forest, Lickey & Clent Hills, Kempsey, Malvern Hills and Hartlebury
- In the flooding of 2000 two of the locations with over 100 properties flooded were in Worcestershire, 140 in Bewdley and 505 in Stourport.

(table continued on next page)

DEFRA - Draft Code of Best Practice for Carbon Offset Providers: Accreditation requirements and procedures.

UKCIP - http://www.ukcip.org.uk/

Tyndall Centre for Climate Change Research http://www.tyndall.ac.uk/



Headline evidence (continued)

Soils

EVIDENC

Ш

Planning for Climate

Change in Worcestershire

- Soil moisture is predicted to decrease by between 12%-23% annually, and dramatic changes are expected in summer of 22% to 42% by the 2080s, due to a likely drier and warmer Worcestershire.
- Lower soil moisture due to lower summer rainfall and higher temperatures is likely to increase the risk of subsidence. Areas particularly at risk are buildings on clay soils, including areas in eastern Worcestershire, especially Evesham and Pershore.

Potential Benefits

- Increased summer temperatures and lower cloud amounts could increase demand for outdoor recreation and leisure.
- A longer growing season may have potential benefits for the agricultural sector including the possibility to grow new crops such as lavender, sunflowers, mint and hemp as well as exotic crops.

Although not possible to single out particular events being caused by our changing climate, Worcestershire has in recent years experienced quite regular extreme weather events in the form of floods in particular:

- 2007 58mm of rain fell in 2 hours on the 19th of June and 226mm as a whole in June. This is over four times the monthly average.
- 2007 in July flooding at Worcester reached a peak of 5.3m the previous highest recorded level was 5.22m in March 1947.
- 2007 at Upton upon Severn 90mm of rain was recorded on the 20th of July this equated to almost two months rain in one day. River levels near Upton reached a peak of 5.93m on the 22nd of July the previously highest recorded level was 5.76m in March 1947.

- 2007 the River Avon in Evesham reached a peak of 5.52m on the 21st of July almost 300mm higher than the previous peak in the 1998 floods of 5.23m and is approximately five metres above normal summer river levels.
- 2004 on the 26/27th of April
 Worcestershire was hit by storms with
 many homes and businesses struck by
 lightening, 43mm of rain fell near
 Worcester in 2 hours the equivalent of
 1 months rainfall.
- 1990 The highest maximum temperature recorded in Great Malvern Worcestershire since 1983 is 35.9°C, recorded on 3rd August 1990.
- The growing season in Worcestershire is an average of 304 days and evidence shows that this has increased by 30 days since the 1900s.

The carbon emissions in Worcestershire

In the absence of County level data on emissions the County Climate Change Strategy scaled down national statistics to Worcestershire level coupled with census and traffic data. This calculated that Worcestershire's homes, businesses, public organizations and transport generates an estimated 5.4 million tonnes of CO2 annually based on 2001 figures. It is important to note that this figure excludes electricity consumption.

Defra estimates that domestic CO2 emissions for the County are approximately 1,398,000 tonnes per annum, which equates to roughly 2.6 tonnes of CO2 per capita¹⁰. This is slightly higher than the Regional and UK averages, at 2.4 and 2.5 tonnes per capita, respectively. Domestic CO2 emissions account for around 28% of Worcestershire's total CO2 output, with industrial and commercial emissions accounting for around 30%. The greatest contributing sector is road transport, with 40% of the county's total CO2 emissions. This represents about 11% of the region total emissions.

Full statistics are available from:
http://www.defra.gov.uk/environment/statistics/globatmos/galocalghg.htm



6. Opportunities for a way forward

As demonstrated by the models described, climate change will affect different parts of the County in different ways thus necessitating different responses. Coupled with the real pressure for significant growth in the County it is clear that climate change needs to be integrated and taken into account in preparing future planning policy. Well thought out planning policies can make a significant positive contribution to meeting the challenge of climate change. The following section sets out potential means of addressing the climate change challenges, in terms of both mitigation and adaptation, in Worcestershire via planning policy.

There may be scepticism to radical steps but undoubtedly they are technically feasible and are already being implemented in other parts of the country and indeed within Worcestershire and are illustrated where possible in the case studies in annex 4.

7. Menu of adaptation and mitigation options and delivery mechanisms

Regional and local planning strategies should implement the key objectives of the Climate Change PPS by tailoring policies to local circumstances and need. In delivering an appropriate response to climate change strategies should be widely applicable rather than attempting to cover every eventuality.

Mittig (of c	Climate Change issue
(of cause)	iate nge e
 Include CO2 reduction policies in line with regional carbon reduction targets and promote low or zero carbon emissions development. A requirement that Local Authorities in their LDD's will need to demonstrate how they intend to contribute towards the required 60% cut in CO2 emissions by 2050. Planning authorities should utilise the current (UKCIP02) and future (UKCIP08) climate change scenarios to assess the likely impacts of current and future climate change. Regional planning authorities should adopt a cross boundary approach to addressing climate issues. Collaboration will be needed between neighbouring authorities and also partnerships and infrastructure and utilities providers. Consideration should be made of the cross boundary impacts of extremes of weather, areas of water stress i.e. Redditch, Bromsgrove and Stratford upon Avon district councils. 	Regional Spatial Strategy
• Give local commitment to tackle climate change. Implement the County climate change strategy reflecting national obligations. • Seek demonstration projects for sustainable construction methods including the Code for Sustainable Homes, BREEAM, SUDS and renewable energy. • Promote exemplar zero carbon initiatives and disseminate lessons learnt and best practice. • Promote the use of low carbon materials in construction. • Support the extension and creation of new woodland habitats to act as both wildlife corridors and carbon sinks and to provide a future source of biomass fuels.	Community Strategy / Local Area Agreement
Appraisal should explain how climate change issues have been identified, managed and how they will be resolved. In developing climate change indicators for LDD's regard should be given to the Sustainability Appraisal of the Regional Spatial Strategy to inform likely future trends. Climate change objectives and indicators should take account of both climate change mitigation and adaptation.	Sustainability Appraisal
 Restore minerals sites to act as carbon sinks and/or to link semi natural habitats. Set policies to maximise the use of recyclable materials on construction sites. 	Minerals Core Strategy
 Promote positive energy from waste policies including the capture of methane and separation of food waste for anaerobic digestion, pyrolysis or gasification. Utilise heat from such processes for community heating schemes or for heat intensive industries via heat mapping. Allocate sites for the separation and recycling of waste materials i.e. Norton CMRF. 	Waste Core Strategy

7. MENU OF ADAPTION AND MITIGATION • Planning for Climate Change in Worcestershire

7. MENU OF ADAPTION AND MITIGATION • Planning for Climate Change in Worcestershire

Adaptation (to impact)	Climate Change issue
 Require Local Development Documents to demonstrate how they will respond to the impacts of future climate change in their area. Guide strategic development to locations offering greater protection from flooding. Erosion, subsidence, fire and water shortages. Develop policies to minimise the extent of hard land surfacing or landscaping. Develop strategic policies for land management in rural and urban localities as carbon sinks, flood management, reducing the 'heat island' effect and providing open space. Opportunities should be explored for the identification of cross boundary adaptation measures for natural processes such as migration corridors or floodplain restoration i.e. Severn and Avon Wetlands Partnership. 	Regional Spatial Strategy
 Reduce water usage from 130 litres a day. Develop means of monitoring CO2 emissions. Develop and maintain a data base of evidence to inform the Local Climate Impacts Profile (LCLIP). Implement NI 188: Planning to Adapt to Climate Change from levels 1-4. 	Community Strategy / Local Area Agreement
	Sustainability Appraisal
	Minerals Core Strategy
	Waste Core Strategy

Climate	Regional Spatial	Community	Sustainability	Minerals Core	Waste Core
Change	Strategy	Strategy / Local Area Agreement	Appraisal	Strategy	Strategy
Mitigation	 The capacity and constraints 	Sign up to the	 The Sustainability 	 Restore minerals 	 Promote positive
(of cause)	for renewable energy within	Nottingham	Appraisal should	sites to act as	energy from waste
	should be explored. Such a	Worcestershire	explain now climate change	carbon sinks and/or to link semi	policies including the capture of
	study can include heat	Climate Change	issues have been	natural habitats.	methane and sep
	mapping of potential large	Strategy pledge.	identified,	 Set policies to 	aration of food
	scale heat users, the energy	 Host climate change 	managed and how	maximise the use	waste for
	characteristics of future	conference/ work	they will be	of recyclable	anaerobic
	developments to explore the	shops to disseminate	resolved. In devel	materials on	digestion, pyrolysis
	capacity constraints on	best practice.	oping climate	construction sites.	or gasification.
	renewables technologies	 Address the energy 	change indicators		 Utilise heat from
	including connection to	efficiency of existing	for LDD's regard		such processes for
	infrastructure, availability of	housing stock.	should be given to		community heating
	fuel supply, wind mapping	Develop and	the Sustainability		schemes or for
	and environmental	implement local	Appraisal of the		heat intensive
	constraints i.e. areas prone	carbon off setting	Regional Spatial		industries via heat
	to subsidence or statutory	schemes.	Strategy to inform		mapping.
	designations.		likely future trends.		 Allocate sites for
			Climate change		the separation and
			objectives and		recycling of waste
			indicators should		materials i.e.
			take account of		Norton CMRF.
			both climate		
			change mitigation		
			and adaptation.		

Adaptation (to impact)

• Seek win-win situations from adaptation strategies eg flood defence and green infrastructure.

Presumption against development that is not climate change ready

vard national sustainable

development standards

where

local circumstances

require

으

should be

set in line

with national policies

as

the

ó

Climate Change issue

Local Development Frameworks

Local Development Frameworks - Adaptation

Biodiversity - identify, promote and protect species at risk and their favourable habitats and reinstate fragmented habitats to dispersal and adaptation to climate change thus giving importance to habitats outside of the statutorily designated system. Vulnerability to climate change should be assessed and adaptations options considered in LDD's

of passive

building principles including

solar orientation and natural ventilation eg

Redhill School

- dentify and create green corridors to promote connectivity of semi natural habitats to allow species to

- Safeguard open space and its multi functional role for floodwater storage, stock particularly in
- from new developments
- t a precautionary approach by guiding new developments and infrastructure to locations that dence, erosion, water shortage whilst adapting development design to such effects.
- stock including the extension of assist with retro fitting of existir nsion of CHP sch of existing building including: provide areas of open

and explore the

of carbon off

- identify potential to reduce by exploring the potential of energy from waste, , efficiency

Local Development Frameworks - Mitigation

Climate Change issue **Local Development Frameworks**

- Equal weight should be given to Climate change as against other policies
 Evidence base for the district should be established to identify, the capacity constraints for renewable energy technologies within the district, impacts of and vulnerability of local infrastructure, the capacity and future development on biodiversity and the opportunities
- the current (UKCIP02) and future (UKCIP08) climate change scenarios ō
- ds Sustainability Checklist to development
- and provide good accessibility to public and sustainable modes of travel
- as housing developments
- Avoid development in areas of flood risk
- Greenfield/greenbelt sites where brownfield sites are not available and where developments can deliver sustainability/climate
- extent of hard land surfacing or landscaping
- Develop policies to incorporate on site renewable energy equipment to reduce carbon emissions by at least 10% after energy conservation measures installed, without placing an undue burden on the developer.
- Use local development orders to extend permitted development rights for renewable energy and low heating private
- energy
- Introduce policies that promote CHP centres, schools, health facilities. schemes particularly on industrial sites 윽 of new community infrastructure i.e.
- can be found in the Planning for Water and Planning for Renewable Energy paper

7

MENU OF ADAPTION AND MITIGATION

Planning for Climate Change in Worcestershire

8. Monitoring and further work required

As the previous pages illustrate the implementation of the suggested actions in this paper will principally be via various planning policy documents. These will each in turn be monitored by Local Planning Authorities who will report on progress through their annual monitoring reports. For each of the climate change related policies included in the planning documents there will need to be an associated indicator. This may require the development of additional indicators for which Annual Monitoring Reports (AMR) may make use, and these are already being collated in the County via the Worcestershire Partnership Environment Group's State of the Environment Report 11 and the County Climate Change Strategy which include data for Worcestershire on:

- Global hectares per person
- Number of properties at risk of flooding
- Number of days exceeding high rainfall and temperature
- Carbon dioxide emissions
- Effects Leading to Climate Change;
 Mitigation of Climate Change;
 Impacts of Climate Change;
 Awareness raising. Further information on climate change indicators is included within appendix 5.

Local Development Documents may be reviewed at regular intervals and it will be important that they are reviewed with regard to their impacts on, and the effects of, climate change as they set the framework for built development that may last 50 years or more.

Information reporting, again via the Local Planning Authorities annual monitoring report, on the significant sustainability effects forecast in the Sustainability Appraisal but also Strategic Environment Assessments of other plans, will provide further data on climate change. Other existing sources of indicators at a UK and regional scale include Defra's Sustainable Development Indicators in your Pocket 2007. These include additional indicators although at a national scale only on:

- Greenhouse gas emissions
- Carbon dioxide and other emissions by end user

A potential source of indicator are the Local Area Agreement Indicators used by government to evaluate the effectiveness of local service delivery for which planning authorities already collect data. The new performance framework set out by the Local Government White Paper contains 198 performance indicators and include new indicators on climate change. NI 188: Planning to Adapt to Climate Change will measure local authorities on assessing and managing the risk and opportunities from climate change and incorporating actions into authority and partners strategic planning.

As work on the requirements for Code for Sustainable Homes and carbon monitoring by local authorities progresses there will be developed a detailed monitoring programme to assess progress towards achieving targets.

Planning for climate change is a relatively new policy arena for the planning system. Accordingly it is proposed that this paper be reviewed and updated on a regular significant but essential challenge will be to refine the data in the monitoring reports to a Worcestershire and district scale so as to help establish the future evidence base and to update targets as evidence becomes available.

Effective monitoring and review is essential in securing responsive action to

basis so to revise suggested actions and

report on the improved evidence base

and the legislative requirements. A

essential in securing responsive action to tackle climate change. The successful implementation of policies on climate change depends on active stewardship regionally and locally (Para 34 of PPS 1 annex).

Further Work

This paper represents the first attempt within the County to bring together the latest guidance and approaches towards addressing climate change. In its preparation it has become apparent that much further work is required to fully embed climate change into policy making. To this end the paper will be reviewed as legislation and guidance becomes available and a programme of further work developed to address the ideas within the paper. Whilst the County Council has produced/drafted this guidance it will look to District Planning Authorities, stakeholders and partnerships to contribute toward areas of further work that may include:

1. Exploring how Worcestershire's landscape character and biodiversity will be affected by climate change and what we can do to help adapt to it. This study can inform reviews of this paper and RSS phase 3

- 2. Look at ways to restore exhausted minerals sites in light of climate change e.g. flood storage/ re-connecting habitats and opportunities to do so within Worcestershire.
- **3.** Explore the rural economic renaissance opportunities arising from climate change e.g. tourism, new crops and longer growing seasons.

MONITORING AND

FURTHER WORK

Planning for Climate Change in Worcestershire

- **4.** Explore the potential for a carbon off setting fund and criteria/policy.
- 5. Assessment of the County's potential to accommodate renewal and carbon technologies including landscape sensitivity, availability of fuel sources and identification of sites suitable for technologies and supporting infrastructure.
- **6.** Modeling of climate impacts using the UKCIP08 tool (when launched) to identify areas of risk or impacts on those areas as identified as being at risk within the county.
- 7. A quantitative and qualitative assessment of carbon emission in order to create a baseline in which to accurately monitor and evaluate reduction options for integration into policies including emissions scenarios testing using the Resource and Energy Analysis Programme (REAP) to model likely trends in emissions under alternative forecast scenarios.
- 8. Complete a risk based assessment and compile a register of vulnerabilities of infrastructure and locations within the county to climate change both now and under future scenarios in line with National Indicator NI 188: Planning to Adapt to Climate Change.

Technical Research Paper

Worcester Partnership Environment Group www.worcestershirepartnership.org.uk/wpeg/soe

Appendix 1 Consultees

Advantage West Midlands
British Waterways

Bromagraya District Council I

Bromsgrove District Council LPA

Central Networks/EON

Civic Trust

Cotswold AONB Conservation Board

DEFRA

Destination Worcestershire

District Local Strategic Partnerships

English Heritage

Environment Agency

Forestry Commission

Government Office West Midlands

Hereford and Worcestershire Chamber of Commerce

Home Builders Federation

Malvern Hills AONB Partnership

Malvern Hills District Council LPA

Natural England

Redditch Borough Council LPA

Severn Trent Water

Sport England

Sustainability West Midlands

Transco Gas

University of Worcester

WEEAC

West Midlands Centre for Construction Excellence

West Midlands Climate Impacts & Adaptation Partnership

Woodland Trust

Worcester Bosch

Worcester City Council LPA

Worcestershire NHS Primary Care Trust

Worcestershire Local Strategic Partnership

Worcestershire Wildlife Trust

Wychavon District Council LPA

Wyre Forest District Council LPA

Appendix 2 - Policy and Further Advice

The Government has set a target to reduce carbon dioxide emissions by 60% in 2050 and 26-32% by 2020, against a 1990 baseline. The Government has also put in place a number of policies with the aim of delivering this ambitious target.

The **Draft Climate Change Bill** will see the delivery of these carbon reduction targets placed in statute and set of carbon budgets will be produced limiting carbon dioxide emissions in successive 5-year periods starting in 2008-2012. The series of carbon budgets will provide a framework for the reduction of carbon emissions.

The Local Government White Paper notes the pivotal role that Local Government has in achieving sustainable development and mitigating and adapting to the predicted future effects of climate change. Worcestershire has adopted a Climate Change Strategy and a number of authorities including Redditch, Worcester City and Worcestershire County Council have signed up to the Nottingham Declaration 12 and in so doing have pledged to "actively tackle climate change and work with others to reduce emissions".

Both the Local Government White Paper ¹³ and the supplement to PPS1 Planning and Climate Change recognise the role of planning in championing climate change issues, and notes that "spatial planning should be used to achieve more sustainable development and support the move towards low carbon living" (Annex F21).

Planning Policy Statement: Planning and Climate Change - Supplement to Planning Policy Statement 1. Sets out how planning should contribute to reducing emissions and stabilising climate change and take into account the unavoidable consequences. The policies in this PPS should be fully reflected in the preparation of Regional Spatial Strategies and by planning authorities in the preparation of Local Development Documents.

The **Draft West Midlands Climate Change Action Plan** aims to provide a strategic framework for actions to address climate change. The Action Plan aims to target and monitor progress in reducing carbon emissions;

The Worcestershire Partnership
Climate Change Strategy covers the
period 2005 - 2011 and provides a
framework for actions by members of the
Worcestershire Partnership to tackle
climate change. The Strategy sets out
what can be done to achieve these aims.
The strategy identifies areas of activity
that will have the biggest impact and over
which Partnership members may have
either control and/or influence and
highlights, in particular, the importance of
awareness raising and education on
climate change.

Nottingham Declaration -

http://www.energysavingtrust.org.uk/housingbuildings/localauthorities/NottinghamDeclaration/

Local Government White Paper - Strong and Prosperous Communities, Annex F, DCLG.





Advice and Further Reading

APPENDIX

Planning for Climate Change in Worcestershire

CABE - Building for Life: Delivering Great Places to Live.

Cambridgeshire Horizons - Quality of Life Programme: Green Infrastructure Strategy.

Communities and Local Government - (2006) Planning for a Sustainable Future: White Paper.

Communities and Local Government - (2006) Building a Greener Future Towards Zero Carbon Development.

DCLG - Code for Sustainable Homes.

DCLG - Planning Policy Statement: Planning and Climate Change - Supplement to Planning Policy Statement 1 (December 2007).

DCLG - Planning Policy Statement 22: Renewable Energy, (August 2004).

DTI - Planning for Passive Solar Design.

Defra (2007) Conserving biodiversity in a changing climate: guidance on building capacity to adapt.

Energy Savings Trust - Energy Savings Trust Planners Pack.

Energy Saving Trust (2005) Community heating for planners and developers.

English Heritage - Climate Change and the Historic Environment (2007).

English Nature (2006) Spatial planning for biodiversity in our changing climate.

Milton Keynes Council - Supplementary Planning Document: Sustainable Construction Guide (April 2007).

ODPM - Planning Response to Climate Change - Advice on Better Practice. (September 2004).

ODPM - Sustainability Appraisal of Regional Spatial Strategies and Local Development Documents (2005).

Securing the Future - Delivering the UK Sustainable Development Strategy.

South East Regional Assembly - Adapting to Climate Change Impacts on Water Management: A Guide for Planners (March 2007).

South East Regional Assembly - Climate Change Mitigation and Adaptation Plan. (March 2007).

Sustainability West Midlands - The Potential Impacts of Climate Change in the West Midlands (2004).

Sustainability West Midlands - West Midlands Sustainability Checklist.

Sustainability West Midlands - Planning for Sustainable Homes: Meeting the Low Carbon Challenge (February 2007).

Town and Country Planning Association - Biodiversity by Design: A Guide for Sustainable Communities (2004).

Town and Country Planning Association - Climate Change Adaptation by Design: A Guide for Sustainable Communities (2007).

Town and Country Planning Association (2006) Planning For Renewable Energy.

Town and Country Planning Association (2006) Sustainable energy by design.

UKCIP, LGA and I&DeA (2003) Climate change and local communities - How prepared are you? An adaptation guide for local authorities in the UK.

UKCIP (2005) Beating the heat: keeping UK buildings cool in a warming climate.

West Midlands Regional Assembly - Green Infrastructure: A Prospectus for the West Midlands Region.

West Midlands Regional Assembly - West Midlands Regional Spatial Strategy: Phase 2 Revision - Draft Preferred Option.

Woking Borough Council, Climate Neutral Development: A Good Practice Guide.

Worcestershire County Council - Worcestershire Climate Change Strategy (2004).

Worcestershire Climate Change Impacts Study - Worcestershire County Council (2004).

Appendix 3 - Worcestershire's Contribution and Vulnerability to Climate Change

The planning system has a significant role to play in Worcestershire's efforts to tackle climate change. Adaptation and mitigation measures taken now will determine how robust Worcestershire's built and natural environments will be when faced with future climate change predictions. There are only a small number of developments in Worcestershire that have systematically addressed mitigation of greenhouse gas emissions and a few that have attempted to take into account adaptation to climate change.

The Earth's climate is changing. Global surface temperatures have increased in the last century with nine of the ten warmest years occurring in the last two decades. The Central England Temperature has risen by nearly 1° through the twentieth century, and 2003 was the sunniest year on record.

The Worcestershire Climate Change Impact Study (2004) investigated the impacts of climate change on Worcestershire. Using a baseline climate for the County 1961-1990 as average the study investigated the future consequence of a changing climate on Worcestershire. The study looked at predicted changes for three thirty-year periods centred on the 2020s, 2050s and the 2080s under two different global emissions scenarios.

The study identified that by 2080 the annual average temperature will be 2.6 - 4.5C warmer than the 13.4C that it is today. By the 2080s there will also be changes in precipitation with a reduction of 6.7 - 13.7% an annual reduction of 100mm or 11/2 months rainfall. Changes in average annual wind speed are predicted to be small however winter wind speeds may increase by 3.6 - 6% by 2080.

Climate change is already having a wide-ranging impact on Worcestershire. Future climate change scenarios predict a range of impacts upon the climate of the UK and Worcestershire including:

- Increased average maximum temperatures - up to 4.5C by the 2080s.
- More frequent very hot summers and less frequent very cold winters.
- Summer rainfall to decrease by up to 50% by the 2080's.
- Winter rainfall to increase by up to 23% by 2080's.
- More frequent extreme weather events such as storms and floods.

The unseasonal and significant flooding that occurred in the summer of 2007 is a clear indication of the predicted future extreme weather events that will have an adverse impact upon the County's residents and economy. These types of events are not new but are part of an increasing trend of storms, floods and droughts that have already impacted upon the county. With Climate Change accelerating, it is expected that the intensity and frequency of extreme weather such as heavy rain, heat waves and drought will increase.

Research by Worcestershire County
Council as part of the UKCIP Local
Climate Impacts Profile (LCLIP) has
highlighted a range of weather related
events that have impacted upon the Built
and Natural environment of
Worcestershire. The research included a
trawl of local media articles and
interviews with members of staff from the
County and District Councils as well as
partner organisations including
Worcestershire Fire and Rescue Services
and the Environment Agency.

The research highlighted a list of 47 events over a 10-year period 40% of which were flood related and also included Storms, Gales, Drought and Heat waves. The research highlights the

impact on infrastructure; homes, agriculture, recreation, tourism and the local economy, some of the key findings from the impacts of the flooding of summer 2007 are noted below:

The number of houses believed to be at risk of flooding across Worcestershire from Environment Agency predictions, (i.e. homes at 1 in every hundred years or less risk of river flooding), is 4,784. During this event approximately 3,366 homes were believed to have been flooded in Worcestershire.

Highways and Transport were probably the most seriously affected County Council service during this flooding event. A large number of roads across Worcestershire were flooded and many damaged. By the afternoon and evening of the 20th July around 88 roads and bridges were closed to traffic. Many cars were abandoned where floodwaters were too deep to pass through; some vehicles became completely submerged as water levels continued to rise. These abandoned vehicles created hazards once the water receded. Floodwater and the debris it was transporting caused damage to roads countywide. Most notable of all is the B4084 at Cropthorne where a 15m section of road collapsed exposing utility pipes. The costs for repairs to this section of road are expected to be £500,000. A further 29 roads have repair work planned as of September 2007.

A number of flood defences did serve to protect properties including a £6 million flood alleviation scheme completed in 2003 to protect 180 properties in Kidderminster. The system stores water upstream of the town in the 700,000m³ reservoir of Puxton marshes and later the water is slowly released when river levels drop. This was a joint funded project between the Environment Agency and a private developer. (Environment Agency (a), 2007).

In Tenbury 80 (95%) of businesses in the town centre have been seriously affected as a result of multiple flooding events with loss of stock and damage to buildings.

The estimated cost to tourism of the flooding in June and July of 2007 is £150 million 14.

Much of the change in climate over the next 30 to 40 years has been determined by historic greenhouse gas emissions and the inertia of the climate system and we therefore need to adapt to some degree of climate change whether or not future emissions are reduced. Rising concentrations of greenhouse gases from the burning of fossil fuels are contributing to warming of the atmosphere and are contributing to the weather events witnessed in recent years.

In order to mitigate the impact of future climate change we need to reduce Worcestershire's carbon dioxide emissions. The County as a whole produces approximately 5.4 million tonnes of carbon dioxide (CO2), every year and there are strong indications that this is continuing to raise due to increased transport and domestic emissions.

¹⁴ Unpublished research Worcestershire County Council Local Climate Impacts Profile (LCLIP) 2007. Further information contact Sustainability Team, Worcestershire County Council.



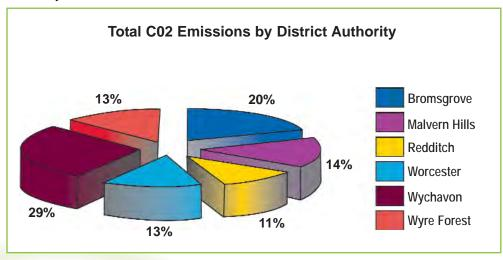
CO2 emissions (tonne	es) Domestic per capita local authority (2005)
Wyre Forest	2.5 (16%)
Redditch	2.3 (15%)
Worcester	2.7 (18%)
Malvern	2.6 (17%)
Bromsgrove	2.7 (17%)
Wychavon	2.6 (17%)

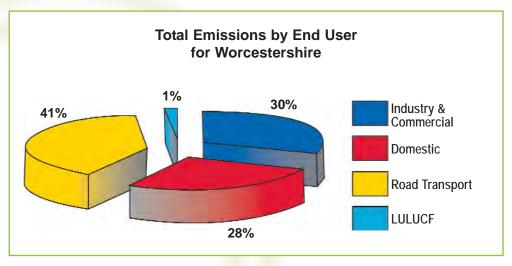
APPENDIX

W

Planning for Climate Change in Worcestershire

The graphs below illustrate the carbon emissions in 2005 for each of the District Authorities in Worcestershire and by end user group and are extracted from Defra's 2005 Experimental Carbon Dioxide Emissions Statistics at Local Authority Level 15.





Full statistics are available from: http://www.defra.gov.uk/environment/statistics/globatmos/ galocalghg.htm

The Worcestershire Draft Climate Change Strategy covers the period 2005 - 2011 and aims to reduce climate change causing emissions by a minimum of 10% from 2001 levels by 2011 and 20% by 2020. These targets are broadly inline with regional and national policies. There are a number of means by which CO2 emissions can be reduced through the planning, construction and design processes.

There is a close relationship between climate change and sustainable development considerations. What is clear is that urgent action is needed on the twin challenges: mitigation to reduce emissions to help avoid more dangerous changes in the future; and adaptation to help us to prepare for unavoidable impacts that are already stored up in the climate system.

Failing to take action and plan for the future could increase risk and incur higher costs as the climate changes. The recent Stern Review on the economics of climate change has raised awareness that the cost of action is nothing compared with the cost to economies and societies from runaway climate change.

When planning for adaptation to future climate change a long lead-in time may be required especially when planning for water resource or habitat creation and particularly when considering future housing requirements. By building adaptive capacity and delivering sound adaptation solutions we can also make cities more attractive with a better quality of life. The following pages identify some of the measures that can be taken to mitigate and adapt for the affects of future climate change and where possible includes case studies of measures utilised throughout Worcestershire. The areas or potential solutions identified are by no means an exhaustive list and readers need to be alert to both existing and emerging evidence and policy upon climate change.



Appendix 4 - Topics

Topic: Energy (Efficiency and Generation)

This chapter should be read in conjunction with the accompanying paper Planning for Renewable Energy in Worcestershire Research Paper. In order to develop further policies and guidance on renewables, the paper seeks to collate relevant baseline information, to allow an informed view to be taken on the need and support for an expansion in renewable energy capacity.

The RSS Phase 2 revision paragraph 2.26 requires that design and construction will need to ensure that buildings are adaptable to the changing climatic conditions predicted for beyond the plan period and evolving socio-economic circumstances. This should include maximising thermal insulation through efficient design and technology and renewable energy technology, where feasible. Natural ventilation, lighting and shading should also be used to minimise resource use.

In order to be on course for the 2050 target of a 60% reduction in emissions the Government states in the Energy White Paper that by 2020 emissions need to be 11-18% lower than they would be if no additional efforts to reduce them were made. For the West midlands this equates to a reduction from the current 41.6 Mt of CO2 to 38.2 Mt (8%) by 2010 and 33.0 Mt (21%) by 2020 16.

In the RSS Phase 2 Preferred Option
Policy SR3 C requires that developers
should "Ensure that all new homes meet
at least level 3 of the Code for
Sustainable Homes and considering the
potential for securing higher standards of
energy efficiency for new homes at level 4
before 2013 and zero carbon level 6
before 2016 (further information see
appendix 9). Offices and other non-

domestic buildings should aim for 10% below the target emission rate of the current Building Regulations by 2016. "Household energy use accounts for more than a quarter of all energy used in the UK. The use of energy in our homes, businesses and public services and in Worcestershire homes accounted for 28% of CO2 emissions ¹⁷ and Industry and commercial accounting for 30%

A large proportion of Worcestershire's existing housing stock is in need of adequate insulation & energy efficient heating & lighting systems whilst the business sector uses much of its energy for heating and lighting. New development presents an opportunity to integrate higher standards of energy efficiency. There is great potential to reduce emissions from both domestic and residential properties by encouraging greater energy efficiency through a mixture of Planning Policies, Building Regulations and Design Guidance including:

- The Code for Sustainable Homes
- The Home Energy Conservation Act (1996) HECA
- Part L Building Regulations
- BREEAM, BRE's Environmental Assessment Method.
- West Midlands Regional Spatial Strategy
- West Midlands Regional Energy Strategy
- West Midlands Sustainability Checklist 18

Sustainable Housing Action Programme 2006-2007
Planning for Sustainable Homes: Meeting the Low Carbon
Challenge. http://www.sustainabilitywestmidlands.org.uk/
assets/userfiles/shap/planning/000181.pdf

Affordable warmth is the ability to heat your home adequately for household comfort and health, without getting into fuel debt as a result. The lack of affordable warmth is known as 'fuel poverty' and a household in fuel poverty is defined as one needing to spend 10% or more of income to achieve adequate warmth for health and comfort.

Assessment of the levels of deprivation and other indicators examined during the drafting of the Affordable Warmth Strategy for Worcestershire suggest that more than 13% or up to 30,000 households in Worcestershire are experiencing some degree of fuel poverty with very high percentages in some parts of all 6 authorities.

The age of housing has a bearing on the building methods and materials used, and so on the energy efficiency and potential for improvements in energy efficiency. The existence of cavity walls first introduced in the mid 1930s provides an opportunity for significant improvement in energy efficiency through cavity insulation. The Energy Efficiency of buildings can be improved by installing proper roof and wall insulation, the use of low energy rated appliances such as fridges and freezers, installing double glazing and encouraging the use of low energy light bulbs.

Case Study 1 The Chase Technology College - Science Block

The project is to provide 14 new science laboratories, with preparation, storage and staff facilities. Worcestershire County Council already pursues an environmental agenda in its building projects, with good use of daylighting, natural ventilation wherever possible, and sophisticated controls systems. The design team have set themselves a target Very Good rating under the BREEAM process.

This building is being designed with a number of innovative and low impact features. Although a feasibility study considered renewable forms of energy such as photovaltaic panels and solar water collectors not to be viable, the design still reduces energy demand by lightwells and passive ventilation stacks. It includes a grass 'sedum' roof to absorb water and provide biodiversity habitats, and also a sustainable drainage scheme to reduce water run off and create educational landscape features.

As well as measures to reduce the carbon dioxide emissions of the finished building, steps will be taken during the construction process to reduce environmental impacts. The energy used by the contractor will be monitored, and it is planned that waste will be minimised ¹⁹.

Full statistics are available from: http://www.defra.gov.uk/environment/statistics/ globatmos/galocalghg.htm

Checklist West Midlands - http://www.checklistwestmid lands.co.uk/

The Chase Technology College http://www.worcestershire.gov.uk/home/tourism/ wcc-property-building-projects-the-chase

Topic: Solar Orientation and Design

Average annual temperatures across the UK are predicted to increase by between 2° and 3.5°C by the 2080s, depending on the emissions scenario. The unusually hot summer of 2003 caused severe disruption and an estimated 2,000 excess deaths in the UK. Global climate models indicate that similarly hot summers could be normal within 30-40 years.

PPENDIX

4

Planning for Climate Change in Worcestershire

Worcestershire is the warmest and sunniest county in the West Midlands with average annual mean temperature of 9.5°C slightly higher than Birmingham at 9.4°C. A failure to adapt buildings to predicted future summer temperatures rises may in future result in overheating of buildings and increase the demand for energy to power air conditioning or cooling units which can in turn lead to increasing emissions.

The adoption of design standards such as BREEAM can also help to reduce the potential for over heating and create energy savings when site layout optimises passive solar gain. Design may include solar orientation to reduce the risk of overheating or incorporating natural cooling to avoid the need for mechanical air conditioning. Other measures may include shutters to prevent excessive solar gain particularly on large glazed solar-orientated windows.

Case Study 2 Red Cross HQ, Worcester.

In June, the British Red Cross opened its new £1.4 million headquarters in Worcester, an environmentally friendly office building.

The building has 'wind catchers' installed on its roof, with two of each set of four acting as inlets, bringing cool, fresh air into the building, and two acting as outlets, regardless of the wind direction and this allows natural ventilation into the deeper parts of the building.

The system uses the pressure exerted by the wind to move fresh air into and around the building. Air is also sucked into the building through louvres in the walls above windows and by automated window opening at night, controlled by a Building Management System (BMS).

Economic factors have been at least as important as environmental ones in persuading the Red Cross to invest in these technologies. Buildings that use passive ventilation use less than half the energy of ones with air conditioning.

Other aspects of the building also help reduce energy consumption. Its lowest elevation faces south, where the sun shines when highest and hottest, to reduce the amount of heat absorbed by the building at that time.

The building has also been designed to take maximum advantage of natural light, thus cutting lighting bills, and solar shading technology is used in the glass on the building to stop solar radiation heating up the building like a greenhouse. In addition, the building makes use of motion sensors in some meeting rooms that dim or turn off lighting if nothing has moved in the room for a certain period of time.

Topic: Water Resources and Management

This chapter should be read in conjunction with the accompanying paper *Planning for Water in Worcestershire*. This paper seeks to bring to the attention of policy makers and decision makers the water issues and options facing the County over the next 20 years and provide options for how we might manage/plan our water resource in the future.

Predicted changes in precipitation as a result of climate change are likely to have wide ranging impacts to people, infrastructure, environments and agriculture. Worcestershire has in recent

years witnessed extremes of water availability from prolonged dry periods to the flooding in 2000 and 2007.

The Worcestershire Climate Impacts Study suggests that future climate change will see a reduction in annual precipitation by 13%. Higher winter precipitation is predicted to mean increased flooding with periods of short intense rainfall. Increases in flood frequency are predicted to have significant impacts not only on urban environments but also on agriculture with flooding in 2000 costing an estimated £6.7 million in the West Midlands (Entec 2003).

Summer Flooding 2007

Sedgeberrow - Heavy rain on 20 July caused extensive flooding over the Avon Catchment. In July 234mm of rainfall was recorded at the Langley gauge near Sedgeberrow which is four times the long term average for the area. At the gauge in Hinton the River Isbourne rose by 4.6m in approximately 12hours to an estimated level of 4.93m, which is over a metre above the levels reached in the floods of April 1998. Approximately 90 properties were flooded with flood levels overwhelming the flood alleviation scheme due to design standards being exceeded; the flood defences required repairing due to damage sustained during the floods.

Tenbury Wells - During June and July, Tenbury Wells was flooded three times due to exceptionally heavy rainfall. Between the 24-26th of June 45 properties were flooded, on the 17th July the surface water drainage system was overwhelmed and further flooding on the 20-21st led to the flooding of 150 properties. The Teme catchment experienced almost a month rain in 2 days. Record river levels seen during the June floods were topped by a further 0.22m, reaching 5.97m - that's almost 15 times higher than the levels we can normally expect during the summer.

Pershore - On the 20th of July a rain gauge near Pershore recorded 90.6mm of rain in 11 hours, nearly double the monthly average. As a result river levels were at some of the highest ever recorded. Pershore has no raised defences and consequently the riverbanks and drains were overwhelmed causing flooding to 120 properties severe traffic disruption and the closure of the B4084 at Cropthorne.

Table continued on next page



Table continued from previous page

Summer Flooding 2007

Evesham - the River Avon in Evesham reached a peak of 5.52m on the 21st of July almost 300mm higher than the peak reached in the floods of 1998 and was approximately five metres above normal summer river levels. Approximately 330 properties were flooded in and around Evesham by both river and surface water. This included properties along Port Street, Waterside, Fairfield Road and surrounding areas, and properties in Hampton. Approximately 20 children who became trapped at their school and guests and staff who were confined to the upper floors of the Northwick Hotel on Waterside in Evesham.

Upton Upon Severn - was affected by heavy rainfall in both June and July on the 20th of July approximately 90mm of rain fell equating to two months rain in one day. Around 70 properties were affected by flooding in Upton. Temporary flood barriers used in June and past floods in December 2006, January 2007 and March 2007 were unable to be deployed on time due to delays caused to the transport infrastructure by surface flooding elsewhere. However had the defences been deployed they would have still been overwhelmed.

Worcester - record flood levels were recorded in Worcester as a result of exceptional flows in the River Teme and heavy rainfall across Worcestershire. River levels at the Diglis gauge in Worcester reached a peak of 5.3m. The previously highest recorded level was 5.22m in March 1947with normal summer levels being around 0.7m. On the 26th and 27th of July 50 to 95 homes were saved from flooding by utilising the Perdiswell floodwater storage area. Upstream of the area 12 to 15 industrial units were flooded on the Blackpole Industrial Estate. An estimated 205 properties were affected by flooding in Worcester.

Bewdley - In June as a whole more than four times the monthly average of rain fell and in July over three times the monthly amount fell. In total around 200 properties were flooded in the Bewdley area. The River Severn did not overflow its banks. However, around 100 properties were flooded as heavy rainfall resulted in surface water flooding the controls to the Water Company's pumping station in Severnside North. This caused the pumps to stop and foul water overflowed into the storm water sewers and the drainage to the flood barrier. These systems were then overwhelmed with the sheer volume of foul and storm water. Three sewers were damaged.

Kempsey - was affected by heavy rainfall in June and July with approximately two months rain falling in one day on the 20th of July. Over 150 properties were affected by flooding in Kempsey in the July flood. On Friday 20 July, properties were flooded by water from the Hatfield Brook, and later as a result of rising levels in the River Severn. Some properties flooded after road gullies and foul sewer drainage were overwhelmed. Some properties which flooded in July had also flooded in the June flood. The Environment Agency is currently assessing the feasibility of a flood alleviation scheme to protect the village.

As the events of the summer 2007 illustrate intense rainfall events can overload drainage systems and lead to localised flooding. The introduction of water management systems at the design stage can assist in mitigating the impacts of increased or sudden intense periods of rainfall predicted in climate change scenarios.

The consideration of water management during site and building design can include the use of SUDS (Sustainable Urban Drainage Systems), grey water recycling, permeable surfaces or the introduction of Green Roofs which can delay run off rates by retaining up to 90% of rainfall.²⁰

Green Roof Centre http://www.thegreenroofcentre.co.uk/pages/Green%20 Roofs%20Fact%20Sheet.pdf

Case Study 3 Hopwood Motorway Services Area M42, Bromsgrove.

The Motorway Service Area was constructed in 1999 and designed to meet a 1 in 25 storm return period with a variety of SUDS techniques in series to improve the flow and quality of run off in stages prior to release into the local watercourse. Areas considered to pose a pollution risk to the environment have used the 'management train' concept in full to ensure good water quality and to deal with unforeseen spillage events. The series of ponds, wetlands and low flow channels behind the Amenity building now form a 'SUDS walk' for visitors with information boards to explain the Sustainable Drainage approach to managing rainfall on development sites.







Topic: Sustainable Waste Management

The breakdown of waste in landfill emits green house gases such as carbon dioxide and methane (which is 23 times more potent than CO2), typically 45% - 65% of landfill gas is methane. In addition waste also creates emissions through processing and transport and leads to the depletion of natural resources. Worcestershire produces relatively high levels of waste, most of which goes to land fill, (currently 77% of domestic waste) and in 2006 it cost over £28 million to dispose of waste in Herefordshire and Worcestershire.

In 1999 about 11.7 million cubic metres of licensed landfill void space was available within Worcestershire for biodegradable waste. This was equivalent to 10.4 years supply at current rates of input.

The National Waste Strategy 2000 sets a target, by 2005, to reduce the volume of industrial and commercial waste landfilled to 85% of 1998 levels. The waste strategy has set targets to manage waste more sustainably and to increase the recycling of municipal waste to recycle or compost at least 30% of household waste by 2010 increasing to at least 33% by 2015.

Reducing the amount of waste going to landfill can help to reduce the emission of greenhouse gases. The waste hierarchy aims to decrease waste production and increase the recovery of value from waste (re-use it, recycle it, or recover value in other ways i.e. through energy from waste).

Currently an estimated 5% of total renewable electricity produced in West Midlands is generated in Worcestershire. This is mainly from energy from waste resources, for example generation of electricity from landfill gas at Hill & Moor landfill near Pershore, (equivalent to 2-3 wind turbines), and at closed landfill sites such as Martley.(Climate Change Strategy).

The Joint Municipal Waste Management Strategy for Herefordshire and Worcestershire 2004-2034 forms the framework for the management of municipal waste in the Worcestershire. Policy 14 of the Waste Strategy states that "Opportunities for more sustainable waste management will be sought in new developments wherever possible as part of the planning process - such as provision of home composters and recycling sites".

% of Household waste recycled or composted by Local Authority (2005-06) Bromsgrove 36.7 Wyre Forest 23.6 23.5 Malvern 19.8 Worcester Wychavon 18.6 Redditch 16.9 28.6% + 180% West Midlands

The Code for Sustainable Homes has been developed to enable a step change in sustainable building practice for new homes. The Code measures the sustainability of a home against design categories and includes a minimum standard for waste helping to encourage household recycling and reducing the impact of future housing stock on the environment.

As a minimum standard a site waste management plan should be in place and provision should be made for adequate space storage of containers for relevant Local Authority refuse collection/recycling schemes.

Case Study Norton Co-mingled Materials Reclamation Facility (CMRF)

In July 2007, Worcestershire County Council approved a planning application from Severn Waste Services for a new Commingled Materials Reclamation Facility (CMRF) to be built at the Area 7 Business Park at Norton, approximately three miles south east of Worcester.

The new CMRF, to be commissioned in 2009, will receive, sort and despatch all the clean recyclables collected from households across Worcestershire and Herefordshire. It will have a capacity to receive and sort 105,000 tonnes of recyclable material per year.



Topic: Biodiversity and Landscape

Climate change is likely to have an effect on most or all ecosystems. The distribution patterns of many species and communities are determined to a large extent by climatic parameters. Worcestershire has many plants and animals that are national rarities and encompass species that are at the extent of either of their Northern or Southern ranges. Although climate change may not currently be seen as a particularly important factor affecting biodiversity in the County, the indications are that it will become more significant and will need to be taken into account when developing action plans. The future impacts of climate change on Worcestershire's biodiversity may include:-

- Damage to trees and woodlands from high winds.
- Increased risk of wetland drying out as a result of higher temperatures in turn reducing species diversity.
- Warmer winters and fewer frosts may extend the growing season of some species but conversely may impact on the ability of some plants to produce fruits particularly commercial grown top fruits i.e. apples. The warm and wet summer of 2007 impacted on crops of Mistletoe and Holly at the December auction in Tenbury Wells. The annual auction, which has been held for 150 years, had bumper crops of Mistletoe that thrives on warm damp conditions however the summer weather increased prices for Holly due to the scarcity of berries. (BBC)
- Higher temperatures and reduced rainfall in summer may increase the risk of outdoor fires. Five main areas in Worcestershire have been identified as being sensitive to fire risk Lickey/Clent Hills, Malvern Hills, Hartlebury Common, Wyre Forest and Kempsey.

PPS 1 Planning & Climate Change notes that in preparing an appropriate response on climate change, planning authorities through their spatial strategies should "conserve and enhance biodiversity, recognising that the distribution of habitats and species will be affected by climate change". PPS 9 also notes that "development proposals offer the opportunity to build in beneficial biodiversity features as part of design".

The largest opportunities for continuous natural or semi natural habitat are likely to be located on the urban fringes. By bringing together new and existing land areas, a mosaic of native forest, wetland and grassland habitats can be established ²¹. These habitats are the building blocks for green infrastructure that connect towns and cities and also the linkage between the mosaic of central urban habitats and the urban fringe. The planning of urban extensions should therefore explore the impact and interactions between these habitats in the provision of greenspace.

Green infrastructure is defined as the sub-regional network of protected sites, nature reserves, greenspaces and greening linkages. Green infrastructure should provide (where possible) multi functional uses, i.e. wildlife, recreational and cultural experiences, as well as delivering ecological services, such as flood protection and microclimatic control. It should also operate at all spatial scales from urban centres through to open countryside.²²

In planning for green infrastructure a number of benefits can be delivered in mitigating and adapting to climate change and this demonstrates the need for biodiversity to be designed into new and where possible existing developments;

- Carbon Sinks Trees have the capacity to absorb carbon dioxide with 1 hectare of woodland able to absorb the emissions equivalent to 100 family cars.
- Vegetation and areas of open water can provide natural air conditioning helping to reduce the urban heat island effect.
- Vegetation can also provide shading for buildings reducing energy requirements for air conditioning.
- Flood risk can be reduced by reducing excessive run off and capturing rainfall helping to recharge soil moisture and groundwater supplies.

The contributions that green infrastructure can make in tackling climate change are recognised in PPS 1 in planning for new development planning authorities should take into account " the contribution to be made from existing and new opportunities for open space and green infrastructure to urban cooling, sustainable urban drainage systems, and conserving and enhancing biodiversity".

PPS 9 also recognises the opportunity that "Development proposals provide for building-in beneficial biodiversity or geological features as part of design".

Sustainable development, conserving and enhancing biodiversity and the provision of green infrastructure can be viewed as cross cutting themes, examples of which are outlined below:

- The provision of green infrastructure in developments can provide a network of valuable habitats providing stepping stones for species migration and linking fragmented areas of biodiversity importance.
- The inclusion of SUDS schemes in new or existing developments can for instance be integrated within open spaces or in landscaping and the introduction of swales and balancing ponds can provide valuable habitats and increase biodiversity.
- As noted previously the use of green roofs can provide energy efficiency benefits by providing added insulation. Green roofs can also offer biodiversity benefits providing habitats for insects and birds whilst also offering the potential for additional outdoor space where applicable. Green roofs can also reduce rainfall run off rates by up to 90%.
- The planting of street trees can form an attractive and functional element of urban streets the planting of native species as a continuous canopy can increase their habitat potential, particularly for birds and insects.

²¹ Town and Country Planning Association, Biodiversity by Design

²² Town and Country Planning Association, Biodiversity by Design



In managing flood risk it is essential that account is taken of whole catchment interactions. Changes in land management can assist in increasing temporary storage and also be beneficial to flood management by directly affecting the rate of run off feeding water courses²³. The long term effects of soil compaction and degradation has led to increased rates of run off and reduced the potential for storage of moisture deeper within soils.

The re-creation of wet grassland habitats is a key target within the UK Biodiversity Action Plan. Approximately 1% of Worcestershire is currently covered by wetland habitats compared to a previous figure of 20%. The Worcestershire

Biodiversity Action Plan seeks to rehabilitate or create 50 ha of Wet Grassland, 50 ha of Marsh and Fen and 60 ha of Wet Reedbed.

The Severn and Avon Vales Wetlands
Partnership has supported the restoration
of 327 ha of wet grassland representing
54.5% of Worcestershires BAP target.
Restoration work has been undertaken at
Wyre Piddle, Pershore and Longdon
Marsh. Improvements in floodplain
management not only provide the
opportunity to reduce the risk of flooding
but also to provide valuable habitats for
wildlife and opportunities for
diversification by land owners and
farmers.

Case Study Innovative planning: public park acts as valuable flood storage

For over 200 years the public water supply for Worcester came from a waterworks on a four-hectare site on the banks of the River Severn in the urban area. The site was within the functional floodplain but a flood defence was in place, consisting of a high concrete wall.

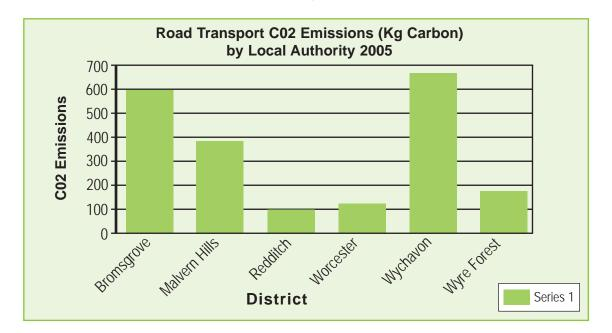
When the waterworks was decommissioned the owners, Severn Trent Water, in partnership with the City Council planning department and the Environment Agency, agreed a scheme to restore the land to a public park, Gheluvelt Park. Major improvements to flood management were achieved by removing the floodwall, removing the 17 brick and concrete tanks, recontouring the site and restoring the active floodplain. The spoil was used to fill the deeper tanks and housing was developed on an adjoining site, not at risk of flooding. A local river (Barbourne Brook) was also broken out of its culvert and allowed to flow freely through the park and into the river.

Worcester was flooded during the summer and the design worked. The park kept flood levels down in the city by providing a much-needed extra four hectares of flood storage capacity (and throughflow of flood water) and the new housing on its edge did not flood. The park was back in use shortly after the floods, hosting a folk and craft fair. (The Pitt Review 2007, Learning Lessons from the 2007 floods).

Topic: Transport

Increased levels of mobility and the rise in private vehicle ownership means that transport is one of the fastest growing sectors for CO2 emissions. The County has above average emissions from transport (approx 27% of county emissions) and this is in part due to the

largely rural nature of the county resulting in a higher dependence on private transport (Worcestershire Climate Change Strategy). The chart below outlines CO2 emissions from transport for each District Authority.



The effects of predicted future climate change will have an impact on transport infrastructure and can include;

- Surface flooding or flash flooding from sudden intense down pours of rain.
- The melting of road surfaces from periods of high temperatures.
- Hot temperatures can cause railway lines to expand and buckle.
- High summer temperatures may lead to increased risk of fires along railway track corridors causing damage to infrastructure and signalling cables.
- Blockage of roads and railways due to fallen trees in storms and high winds.

Weather events have already impacted on Worcestershire's transport infrastructure. Flash flooding in the summer of 2007 led to the closure of 88 roads and bridges in Worcestershire and sections of the railway network between Worcester and Hereford. In July of 2006 the Worcestershire Highways partnership used sand to soak up melting bitumen as temperatures of 34C or more led to melting of the road surface (Lammas, 2007).

Mitigation and adaptation of climate change should be built into transport planning. The development of sustainable transport can help to mitigate for future climate change by reducing reliance on private transport and in turn reducing emissions.

Wetlands, Land Use Change and Flood Management http://www.defra.gov.uk/environ/fcd/policy/wetlands/ Wetlands3.pdf



The supplement to PPS 1 Planning and Climate Change requires planning authorities to develop spatial strategies that deliver sustainable development by delivering "patterns of urban growth and sustainable rural development that help secure the fullest possible use of sustainable transport for moving freight, public transport, cycling and walking; and which overall, reduce the need to travel, especially by car".

RSS (draft) Policy SR2 F notes that Local Authorities should make provision for the full range of sustainable development options and should "provide the necessary public transport infrastructure so as to improve accessibility to employment, services and facilities both within and between settlements, particularly for the least affluent members of society, and give priority to the most low carbon forms of transport, such as walking and cycling, and reducing the need to travel by car, thus minimising the generation of transport-related emissions and the adverse effects associated with such emissions".

In designing new transport infrastructure consideration should be given to the integration of SUDS to improve surface water drainage and reduce the impact on drainage systems.

The creation of green infrastructure and public space in new developments provides the opportunity for the integration of sustainable transport i.e. cycling and walking or the use of existing corridors such as canal networks.

Topic: Tourism and the Economy

The impacts of future climate change are likely to mean economic constraints from increased frequency of flooding, storm damage and periods of drought will particularly affecting rural locations. However new economic opportunities may also be created in a variety of areas including;

- Agriculture from increased growing seasons and diversification into new crops i.e. grapes, olives, biofuel crops and exotic crops.
- Tourism warmer drier summers will increase demand for outdoor activities. Increased visitor numbers will bring benefits for accommodation providers, shops, businesses and visitor attractions.
- Environmental Industries opportunities will arise from the
 uptake in emerging environmental
 technologies presented by
 government policies that promote
 renewable energy, biofuels, energy
 efficiency, waste minimisation and
 research.
- Forestry increased use of renewable fuels such as biomass from woodfuel will provide economic opportunities for woodland managers, processors, fuel suppliers and diversification opportunities for farmers and land owners.
- Management and professional employment - engineering, accountants, lawyers, architects, environmental consultation.

There are opportunities for Worcestershire businesses to access the growing Low Carbon Market (Energy efficiency and renewables). If 50% of the domestic energy efficiency measures listed in Annex B of the West Midlands Energy Strategy were implemented then this would mean expenditure of approximately £1,500 million.

Research has shown that for every £40,000 invested this would create 1 job therefore the potential level of expenditure could create 37,000 in the West Midlands. Tourism in Worcestershire is a major part of the economy and is the third largest sector behind retail and manufacturing. However these benefits must be managed to mitigate the affects on the natural environment and climate change from tourism activities and development. A growth in tourism will bring increased pressure on transport infrastructure with public transport currently only making up 6% of visitor transport.²⁴ Increased visitor numbers may also bring pressure on water resources particularly in drier summer months.

The planning system can play a pro-active role in helping tourism and the economy to develop and thrive by mitigating for and adapting to future climate change and this can be achieved by ensuring that benefits are delivered in the most sustainable manner possible. The careful design of tourism and business/industrial park locations can help to make them more sustainable and opportunities should be sort for exemplar developments.

Case Study Heat wave Summer 2003

The heat wave of summer 2003 saw temperatures in the Vale of Evesham reaching 36.4C. Across Worcestershire tourism levels increased with the Severn Valley Railway receiving 5,000 more visitors than the previous year and Worcester City tourism receiving 400 enquiries a day for accommodation.

Worcestershire Climate Change Impact Study, 2004. http://worcestershire.whub.org.uk/home/ wcc-sustainability-climate-impactstudyfullreport.pdf

Topic: Health and Well-Being

PPENDIX

4

Planning for Climate Change in Worcestershire

PPS1 paragraph 16 requires development plans to "deliver safe, healthy and attractive places to live, and, support the promotion of health and well being by making provision for physical activity."

The built and natural environment in which people live can impact on their health and well-being. The threat of climate change and the urgent requirement to adapt to and mitigate for future effects present an opportunity to reduce health inequalities as environmental and health issues are inextricably linked. In planning for climate change it is vital that the cross cutting nature of climate change and health are recognised and integrated. Some of the potential effects of climate change on people's health are outlined below:

- Extremes of heat may lead to cases of heat exhaustion.
- Extreme weather events or flooding can cause injuries or drowning as illustrated in the floods of Summer 2007.
- Levels of stress and anxiety may increase due to repeated incidents of flooding and lead to ongoing mental health problems.
- Incidents of flooding may cause damp leading to respiratory problems.
- Longer hotter and drier summers can lead to increased incidents of respiratory problems including asthma and hay fever.
- Water-borne disease climate change might increase levels of cryptosporidium and campylobacter in water. Secure sanitation systems should safeguard supplies of

drinking water, but possible contamination of storm water outflows could carry disease into basements and nearby rivers, affecting the health of residents and river users. ²⁵

Environmental improvements and measures to adapt and mitigate for climate change can provide opportunities to maintain or enhance a community's physical health and well being of which some are outlined below:

- The provision of green infrastructure can provide opportunities in hot summer months to shelter from the sun whilst also providing spaces for increased physical activity.
- The shift toward more sustainable methods of transportation including cycling and walking can not only provide the opportunities to reduce carbon emissions but also to improve air quality and provide opportunities for physical exercise.

As noted previously assessment of the levels of deprivation and other indicators examined during the drafting of the Affordable Warmth Strategy for Worcestershire suggest that more than 13% or up to 30,000 households in Worcestershire are experiencing some degree of fuel poverty with very high percentages in some parts of all 6 authorities. Fuel poverty and poor housing can result in cold and damp conditions and be linked to ill health and a rise in winter death rates. In the 5-year period 1993-1998, excess winter deaths in Worcestershire averaged 352 and in much of the county were higher per 1000 population than the average for England and Wales.

Intact and accessible health and emergency service infrastructure are key requirements in emergency situations such as flood events, yet infrastructure such as hospitals and health centres may often be vulnerable to flood hazards. Any resulting breakdown of services thereby creates a situation of double jeopardy for populations suffering the outcomes of flooding or other storm events. Overall planning for health care and emergency infrastructure should therefore take these risks into account.

Infrastructural problems related to climate change may include physical damage to health facilities; communication or power failures, water shortage or contamination and physical damage may render services inoperable. The planning, design and construction of health and other emergency facilities needs to take account of future climate change and avoid physical threats from events such as flooding. Such measures may include

- Designing and constructing facilities that include adaptation and mitigation measures and should be adapted for local requirements.
- Ensure that healthcare and other facilities are built outside flood zones and designed to function effectively in a flood environment.
- Vulnerability analysis of existing facilities may inform the need for redesign or relocation.

The Home Energy Conservation Act (HECA) is part of a national strategy to combat climate change and is primarily focused on the reduction of carbon emissions from homes. Improvements in energy efficiency are also crucial in the achievement of affordable warmth and reducing fuel poverty. Local authorities are required to ensure all social rented housing and 70 percent of vulnerable households in the private sector meet the Decent Homes Standard. Initiatives to improve the energy efficiency and reduce greenhouse gas emissions from existing housing stock also offer opportunities to reduce the negative health impacts of poor quality housing and fuel poverty and to mitigate the impacts of future climate change.

UK Health Impacts of Climate Change - http://www.parliament.uk/documents/upload/POSTpn232.pdf



Appendix 5 - Maps of Areas at Risk of Subsidence, Outdoor Fires & Flooding

The impacts of climate change are likely to vary and the county will become increasingly at risk from extremes of weather and physical changes. The ability of the county and its communities to adapt will vary depending on local geographical, environmental and climatic factors. The maps below illustrate areas at risk from a series of physical and environmental factors including

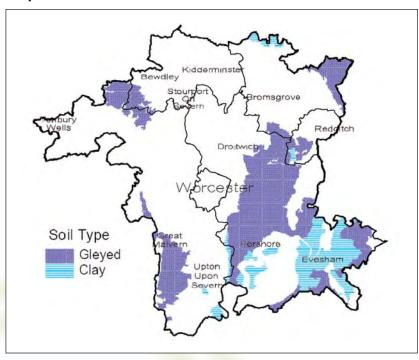
• Subsidence - as a result of the shrinking and heaving of clay soils.

APPENDIX

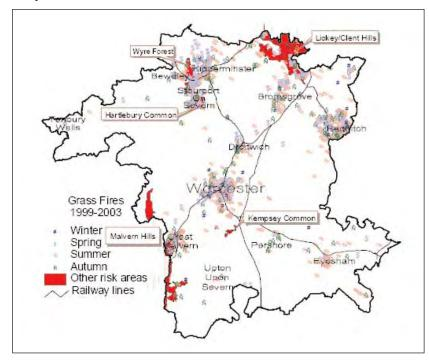
Planning for Climate Change in Worcestershire

- Flood from increased winter rainfall and periods of sudden intense rainfall.
- Fires as a result of periods of prolonged dryness and extremes of temperature.

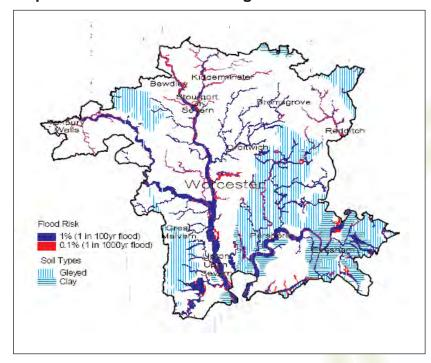
Map of increased risk of subsidence in Worcestershire



Map of areas at risk from outdoor fires in Worcestershire



Map of areas at risk of flooding in Worcestershire



Appendix 6 - Future Climate Modelling

To enable mitigation and adaptation to the future effects of climate change an understanding is required of the likely future impacts at the regional, County and district levels. Both the Worcestershire Climate Change Impact Study (2004) and the Potential Impacts of Climate Change in the West Midlands (2004) draw upon climate information provided by UKCIP02.

Planning

for Climate Change in Worcestershire

The UK Climate Impacts Programme (UKCIP) is responsible for coordinating climate change impact projects. The programme provides climate change scenarios for the UK and has produced climate scenarios for the West Midlands which have been developed jointly by the UK Meteorological Office's Hadley Centre and the Tyndall Centre for Climate Prediction.

The UKCIP(02) presents a set of four scenarios for future climate change for the UK and provide a starting point for assessing climate change vulnerability, impacts and adaptation in the UK. The scenarios describe four alternative climates for the UK labelled, respectively, Low emissions, Medium-Low Emissions, Medium-High Emissions and High Emissions. By the 2080's, the UKCIP02 scenarios suggest that carbon dioxide concentrations may be between 525 parts per million (Low emissions scenario) and 810 parts per million (High emissions). The atmospheric carbon dioxide concentration in 2002 is about 370 parts per million.

The UKCIP02 scenarios for the UK predict the following;

- Average Annual temperature rises of between 2° and 3.5°C by the 2080s.
- Decreases in Annual Average precipitation by 0 and 15 percent by the 2080s.

Whilst climate change models for Worcestershire using the UKCIP02 scenarios suggest;

- Air temperature increases between 2.5-4.1°c
- Greater rainfall intensity and more rain on heavy rainfall days.
- Soil Moisture is predicted to decrease by between 12% to 23% particularly in the summer months.

In October 2008 the UK 21st Century Climate Scenarios (UKCIP08) will be launched. UKCIP08 will utilise advances in climate science to enable users to assess, plan and adapt for climate change. The climate projections will be produced using three emissions scenarios Low, Medium and High and should enable an improved assessment of climate risk.

The regional climate model being used to downscale UKCIP08 will be based on a 25km grid (UKCIP02 previously at 50km grids) and will allow for improved spatial representation of data. Reports produced will give probabilistic projections of climate change and give information on future changes for land areas concentrating on changes in temperature and precipitation. An online collection of maps and graphs will illustrate the changes described and will illustrate the outputs that users will be able to generate using a dedicated web interface²⁶.

Appendix 7 - Climate Change Indicators

Commitments at a national, regional and local level to reduce carbon emissions will require a monitoring framework to enable an accurate assessment of progress towards the targets set. PPS1, paragraph 34 notes the need for effective monitoring and review that should be closely linked at a regional and local level.

Phase 3 of the revision of the WMRSS will consider the need for further work on the development of carbon emission trajectories in line with the supplement to PPS1. To assess progress towards the trajectories introduced a series of indicators will be required that measure change and should assess progress against the objectives of the PPS.

These indicators can be agreed through local partnerships and may include a set of recommended indicators and aggregated from these a set of headline indicators. Suggested indicators may include:

- Annual average surface temperature
- Annual average rainfall broken into Summer rainfall and Winter rainfall.
- CO2 Emissions for County or District.
- Incidents of flooding to include peak and low flows.
- Installed capacity for energy production from renewable sources
- Projected capacity for renewables
- Domestic and sectoral consumption of energy
- Appearance of first leaves on trees.
- Appearance of first migrant species
- Installation of SUDS

- Planting of new woodland.
- Ground water levels.
- New homes built to Code for Sustainable Homes/Eco Homes.
- Retro fitting of homes for energy efficiency
- New Non Domestic buildings to Breeam
- Growth in environmental business sector - New business start ups and inward investment from exiting business.

Whilst some wider environmental, social or economic data required to form an appropriate baseline for climate change monitoring may already be available, there may also be an absence or gaps in information required. It will therefore be necessary to identify additional sources of information and to consult with stakeholders or representatives of other bodies that may already collate or be able to assist in gathering such information. The indicators outlined above are suggestive of those that may be considered and are by no means exhaustive and further indicators may be considered at a local scale.

²⁶ http://www.ukcip.org.uk/scenarios/ukcip08/what_is_ukcip08.asp



Appendix 8 - What is Carbon Zero

The Code for Sustainable Homes was introduced in England in April 2007. Mandatory ratings against the Code will be introduced from May 2008. This means that while it remains voluntary to design and build a home to meet the standards set out in the Code, regulations will mean that from May 2008 those selling new homes will be required to provide information to any prospective purchaser on the sustainability of the home. Where a home is designed and built to the Code and assessed against it, a Code certificate will be provided. Otherwise a statement of nonassessment (a nil-rated certificate) will be provided ²⁷.

PPS1 Supplement - Planning and Climate Change paragraph 32 notes that when discussing requirements for sustainable buildings planning authorities should "specify the requirement in terms of achievement of nationally described sustainable buildings standards, for example in the case of housing by expecting identified housing proposals to be delivered at a specific level of the Code for Sustainable Homes".

The Draft Phase 2 Revision of the RSS Policy SR3 C that local authorities in their LDD's should work toward the achievement of zero carbon developments, by: "Ensuring that all new homes meet at least level 3 of the Code for Sustainable Homes and consider the potential for securing higher standards of energy efficiency for new homes at level 4 before 2013 and zero carbon level 6 before 2016".

However it is currently difficult to define what may be considered Zero Carbon. The current confusion falls in identifying the source of renewable energy for zero carbon developments. The Code for Sustainable Homes, devised by DCLG, insists that any power taken from the grid must be replaced by zero carbon energy fed back into it. However the Treasury's definition of zero carbon (for which zero carbon homes will be exempt from stamp duty), excludes connection to the grid and green tariffs by requiring that heat and power "must be generated either in the home, on the development or through other local community schemes including district heat and power".

Care will be need be taken by those drafting policy relating to zero carbon homes to be aware of the differences in defining the term and they will need to have a clear understanding as to what they expect from a zero carbon development.

²⁷ The Code for Sustainable Homes - Setting the standard in sustainability for new homes.

এই দলিলটি বুঝতে আপনার সাহায্যের দরকার হলে দয়া করে এই নম্বরে ফোন করুন: 01905 25121

اگرآپ کواس دستاویز ہے متعلق مدودر کار ہوتو براہ مہر بانی 25121 01905 پرفون کریں۔

如果你在明白這份文件方面需要幫助的話,請致電 01905 25121。

ਜੇਕਰ ਤੁਹਾਨੂੰ ਇਸ ਦਸਤਾਵੇਜ਼ ਬਾਰੇ ਕਿਸੇ ਸਹਾਇਤਾ ਦੀ ਲੋੜ ਹੈ ਤਾਂ ਕਿਰਪਾ ਕਰਕੇ ਟੈਲੀਫ਼ੋਨ ਨੰਬਰ <mark>01905 25121</mark> 'ਤੇ ਸੰਪਰਕ ਕਰੋ।

Se con questo documento avete bisogno di aiuto pregasi telefonare a 01905 25121

Jeżeli potrzebujesz pomocy w zrozumieniu tego dokumentu, zadzwoń pod nr tel.: 01905 25121

Planning, Economy & Performance Directorate
Worcestershire County Council
County Hall
Spetchley Road
Worcester WR5 2NP

www.worcestershire.gov.uk