## A38 BREP Maps - Scheme F 02



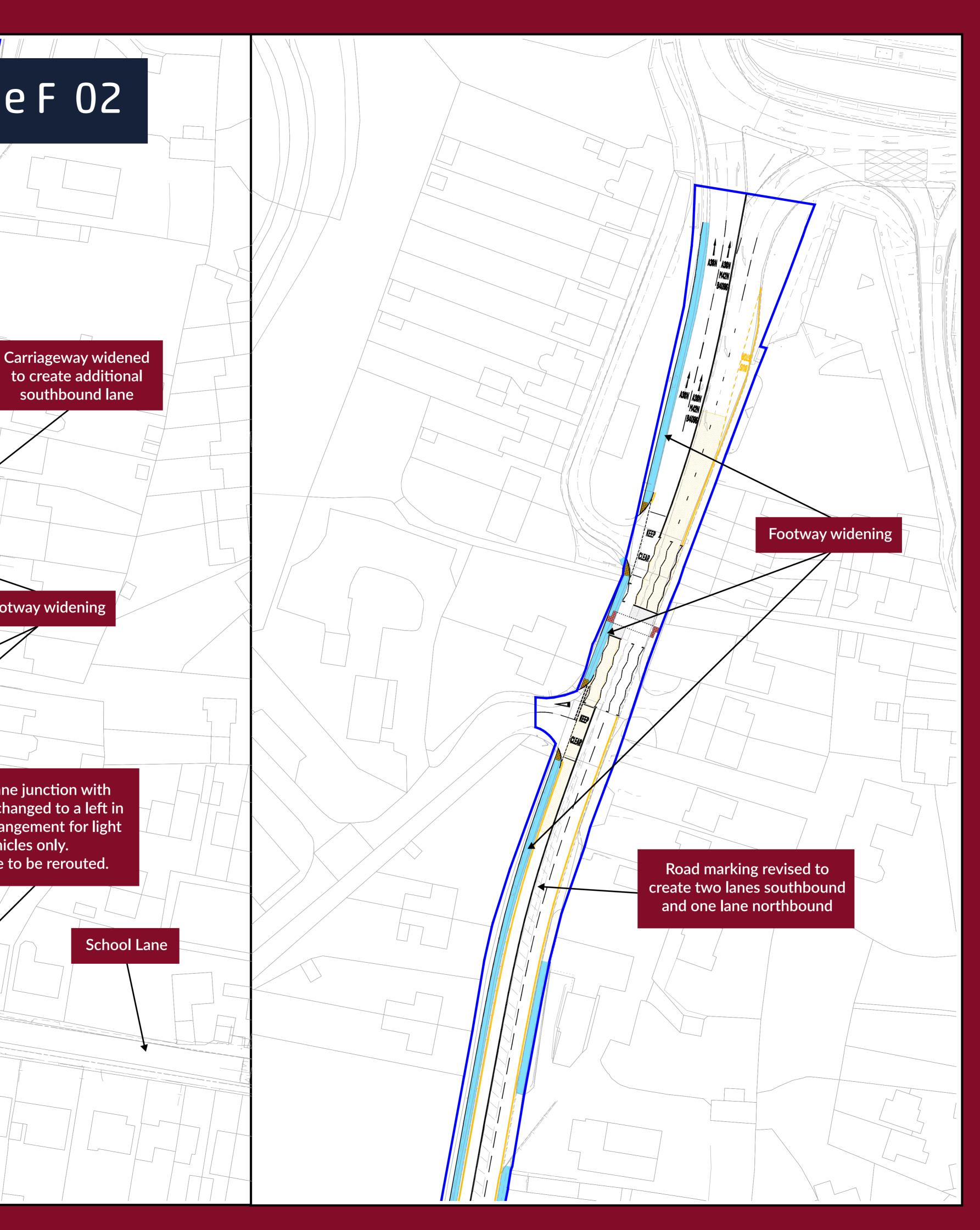
Footway widening

to create additional

southbound lane

School Lane junction with A38 to be changed to a left in left out arrangement for light vehicles only. Bus route to be rerouted.

School Lane



## Legend

Site Boundary


Proposed Design

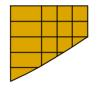
Area of New Carriageway

Area of New Footway/Cycleway

High Friction Surfacing (Buff Colour)

High Friction Surfacing (Black Colour)





Tactile Paving (Buff Colour)

Tactile Paving (Red Colour)

Verge

## **DISCLAIMER:**

This map is not to scale. It is for illustrative purposes only.



Funded by UK Government



worcestershire county council