

DEFINITIVE MAP MODIFICATION ORDER APPLICATION PRIORITISATION

Application	To add a Byway Open to All Traffic to the Definitive Map for Worcestershire in the Parish of Alfrick from road near Cherry Orchard Bungalow OSGR: 7486 5285 along Sandy Lane (U-62252) and UUCR AK-62252 to junction with road (C2064) near Knapp Barn OSGR: 7505 5217.
File Ref	M2049
Applicant	Mrs Roberta Matulja (on behalf of the British Horse Society), Abbey Park, Stareton, Kenilworth, Warwickshire, CV8 2XZ
Date Submitted	24/11/2021

Application Prioritisation Criteria	Score
Conflict Resolution	1
Development	1
Effective use of Resources	2
Level of Support	2
The Wider Public Rights of Way Network and ROWIP Objectives	2
Total	8

Details of how these have been prioritized can be found in the DMMO Application Prioritisation Standard Operational Procedure

Summary of Information provided for Definitive Map Modification Order

The information below provides a summary for accessibility purposes of the scanned original application form documents attached.

Application Reference. M-2049

Applicant Name

Mrs Roberta Matulja (on behalf of the British Horse Society)

Applicant Address

Abbey Park, Stareton, Kenilworth, Warwickshire, CV8 2XZ

The above hereby apply for an order under section 53(2) of the Wildlife and Countryside Act 1981 modifying the definitive map and statement for the area by:

Adding a byway open to all traffic (BOAT)

From: Point C where the path leaves a minor road by Cherry Orchard Bungalow, Alfrick at or near grid ref S074865285

To: Point D where It Joins a minor road known as Stocks Road or Stocks Lane between properties knows as Top Knapp and Knapp Barns at or near grid ref 5075055218 and shown by red dashed fine on the map accompanying this application.

And shown on the map accompanying this application.

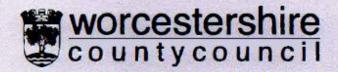
Dated and signed

23rd November 2021

Confirmation was also submitted that Notice was served by the applicant on the following landowners of this application being made.

Affected occupiers, owners and managers of :

The Grange, Alfrick, Worcester, WR6 5HH
Top Knapp, Bridges Stone, Alfrick, Worcester, WR6 5HR
2 Orchard View; Wichenford, Worcester, WR6-6YY
Top Knapp, Bridges Stone, Alfrick, Worcester, WR6 5HR
Knapp Barn. Bridges Stone, Alfrick, Worcester, WR6-5HR



M.O.1 Amended Mar 2019

APPLICATION FOR MODIFICATION ORDER WILDLIFE AND COUNTRYSIDE ACT 1981

TO: MAPPING MANAGER, PUBLIC RIGHTS OF WAY TEAM, WORCESTERSHIRE

COUNTY COUNCIL

OF: WORCESTER WOODS COUNTRY PARK, WILDWOOD DRIVE, WORCESTER

WR5 2LG

I/We: Mrs Roberta M Matulja for and on behalf of the British Horse Society

Of: Abbey Park. Stareton, Kenliworth, Warwickshire, CV8 2XZ

Email address & Tel No: bobbiemat@btinternet.com / 01584 781 283 (Personal) access@bhs.org.uk / 02476 840500 (British Horse Society Head Office)

hereby apply for an order under Section 53(2)of the Wildlife and Countryside Act 1981 modifying the definitive map and statement for the area by:

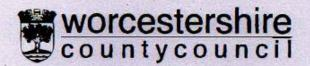
Adding a byway open to all traffic (BOAT)

From: Point C where the path leaves a minor road by Cherry Orchard Bungalow, Alfrick at or near grid ref SO74865285

To: Point D where it joins a minor road known as Stocks Road or Stocks Lane between properties knows as Top Knapp and Knapp Barns at or near grid ref SO75055218 and shown by red dashed line on the map accompanying this application.

I/We.attach / have provided a separate list of documentary evidence (including witness statements, maps atc. in support of this application. YES

Dated November 2312 2021 Signed.



CERTIFICATE OF SERVICE OF NOTICE OF APPLICATION FOR MODIFICATION ORDER WILDLIFE AND COUNTRYSIDE ACT 1981

TO:

MAPPING MANAGER, PUBLIC RIGHTS OF WAY TEAM.

WORCESTERSHIRE COUNTY COUNCIL

OF:

WORCESTER WOODS COUNTRY PARK, WILDWOOD DRIVE.

WORCESTER WR52LG

I/We: Mrs Roberta M Matulia for and on behalf of The British Horse Society (BHS)

Of Abbey Park, Stareton, Kenilworth, Warwickshire, CV8 2XZ

Email & Tel No: bobbigmat@btinternet.com/ / 01584 781283 (personal) access@bhs.org.uk / 02476 840500 (BHS Access Dept.)

I hereby certify that the requirements of paragraph 2 of Schedule 14 of the Wildlife and Countryside Act 1981 have been complied with, and notice has been duly served on the following Occupiers. On the Land Registry Inspire database they are shown as either a) occupiers of land through which the claimed route (ref. WOR-0009 on the British Horse Society Project 2026 database) passes, or b) occupiers of land immediately adjacent to it:-

Name

Address

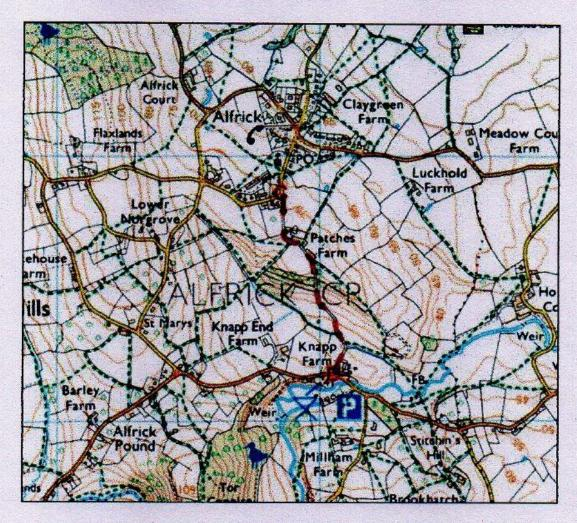


The Grange, Affrick, Worcester, WR6 5HH
The Grange, Affrick, Worcester, WR6 5HH
The Grange, Alfrick, Worcester, WR6 5HH
The Grange, Alfrick, Worcester, WR6 5HH
Top Knapp, Bridges Stone, Alfrick, Worcester, WR6 5HR
2 Orchard View, Wichenford, Worcester, WR6 5HR
Copy Top Knapp, Bridge Stone, Alfrick, Worcester, WR6 5HR
Knapp Bam, Bridges Stone, Alfrick, Worcester, WR6
SHR

The Grange, Alfrick, Worcester, WR6 5HH

Wildlife and Countryside Act 1981

Map to Accompany Definitive Map Modification Order Application



Map produced from extract of Ordnance Survey 1:25,000 scale mapping. When printed on A4 paper, the scale will be not less than 1:25,000 and thus meets the requirement of regulation 2 and regulation 8(2) of The Wildlife and Countryside (Definitive Maps and Statements) Regulations 1993.