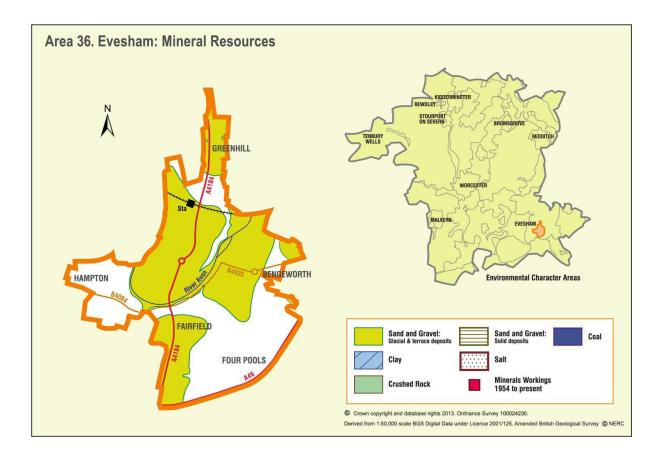
## Appendix 36: Analysis of aggregate resources in Area 36: Evesham



# ECA Summary for the Fourth Stage consultation on MLP (Winter 2018):

### Sand and gravel

There are 3 resource areas identified for sand and gravel in Evesham Area:

- Not significant: 1
- Compromised: 2

#### Crushed rock

There are no resource areas identified in Evesham Area for crushed rock.

#### Non-aggregates

BGS data indicates that there are no non-aggregate mineral deposits in this Area.

## **Overview of resource assessment for ECA 36**

## Sand and gravel resource areas:

Resource number*	Second Stage Consultation		Third Stage Consultation		Fourth Stage Consultation		
	Original estimated resource tonnage (2 tonnes/m³)	Significance	Revised estimate of resource tonnage (1.65 tonnes/m³)	Significance	New resource number (where resource has been split)	Revised estimate of resource tonnage (1.65 tonnes/m³)	Result
36/1	Depth unknown	Not significant	Depth unknown	Not significant			
36/2	Depth unknown	Compromised	Depth unknown	Compromised	Not reassessed		
36/3	Depth unknown	Compromised	Depth unknown	Compromised			

Overview

Resource number: 36/1

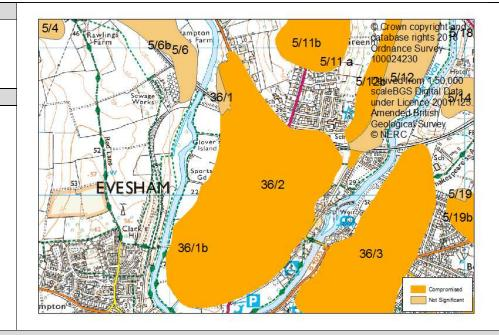
**Resource name:** East Hampton Ferry

Resource area: 36ha
Resource depth: Not known.

Location

OS sheet reference: SP 04 SW

**National grid ref:** 403278, 243724



Resource description:

**Resource description:** 2<sup>nd</sup> terrace (Wasperton) sand and gravel deposit. No exposures.

Assessment of resource for the second consultation on MLP (Autumn 2013)

**Commentary:** A small deposit. This resource area lies to the south of Evesham. There is small-scale dispersed development

across the resource area.

Crude estimate of

Depth not known.

resource:

**Conclusion:** Not significant: Small deposit with no information to estimate the resource in this area.

Not for consideration in defining areas of search.

Assessment of resource for the Third Stage consultation on MLP (Spring 2015)

**Revised estimate of** No change to the assessment.

resource:

**Conclusion:** 

Not significant.

Assessment of resource for the Fourth Stage consultation on MLP (August 2018)

Not reassessed due to resource not being classified as Key or Significant in the Third Stage Consultation

Overview

Resource number: 36/2

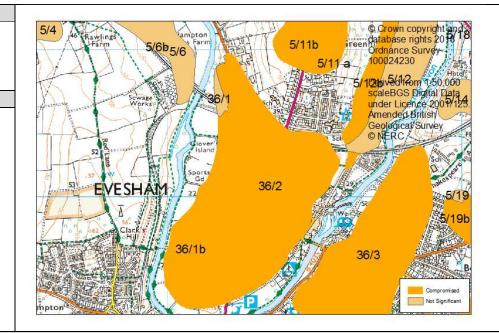
**Resource name:** Evesham west

Resource area: 73ha
Resource depth: Not known

Location

OS sheet reference: SP 04 SW

**National grid ref:** 430661, 244109



Resource description:

**Resource description:** 3<sup>rd</sup> terrace (New Inn) sand and gravel deposits. No exposures.

Assessment of resource for the second consultation on MLP (Autumn 2013)

**Commentary:** This resource area is completely compromised by the settlement of Evesham.

**Crude estimate of** Depth not known.

resource:

**Conclusion:** Compromised by development.

Assessment of resource for the Third Stage consultation on MLP (Spring 2015)

**Revised estimate of** No change to the assessment.

resource:

**Conclusion:** Compromised by development.

Assessment of resource for the Fourth Stage consultation on MLP (August 2018)

Not reassessed due to resource not being classified as Key or Significant in the Third Stage Consultation

Overview

Resource number: 36/3

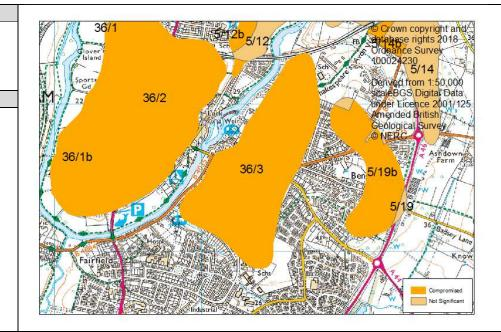
**Resource name:** Evesham east

Resource area: 66ha
Resource depth: Not known

Location

OS sheet reference: SP 04 SE

**National grid ref:** 404389, 243572



Resource description:

Resource description: 2<sup>nd</sup> terrace (Wasperton) sand and gravel deposit. No exposures.

Assessment of resource for the second consultation on MLP (Autumn 2013)

**Commentary:** This resource area is completely compromised by the settlement of Evesham.

**Crude estimate of** Depth not known.

resource:

**Conclusion:** Compromised by development.

Assessment of resource for the Third Stage consultation on MLP (Spring 2015)

**Revised estimate of** No change to the assessment.

resource:

**Conclusion:** Compromised by development.

Assessment of resource for the Fourth Stage consultation on MLP (August 2018)

Not reassessed due to resource not being classified as Key or Significant in the Third Stage Consultation