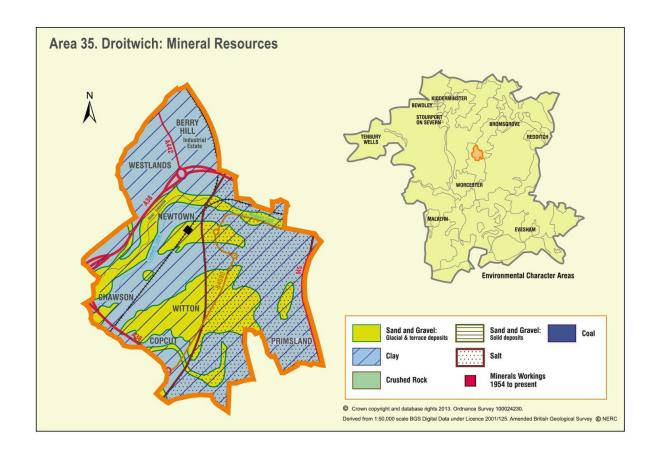
Appendix 35: Analysis of aggregate resources in Area 35: Droitwich



ECA Summary for the Third Stage consultation on MLP (Winter 2018):

Sand and gravel

There are 2 resource areas identified for sand and gravel in Droitwich area:

• Compromised: 2

Crushed rock

There are no resource areas identified in Droitwich area for crushed rock.

Non-aggregates

BGS data indicates that there are deposits of clay and salt in this area.

Overview of resource assessment for ECA 35

Sand and gravel resource areas:

Resource	Second Stage Consultation		Third Stage Consultation		Fourth Stage Consultation		
number*	Original estimated resource tonnage (2 tonnes/m³)		Revised estimate of resource tonnage (1.65 tonnes/m³)		New resource number (where resource has been split)	Revised estimate of resource tonnage (1.65 tonnes/m³)	Result
35/1	2,970,000	Compromised	2,450,250	Compromised	Notropopopo	_	
35/2	Depth unknown	Compromised	Depth unknown	Compromised	Not reassessed		

Overview

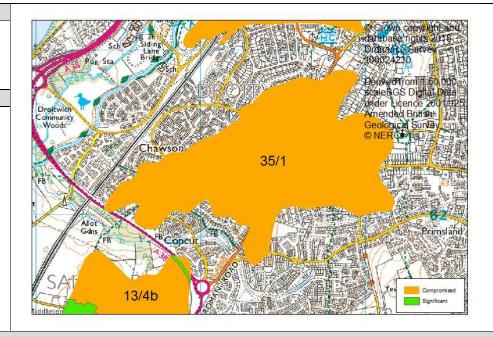
Resource number:35/1Resource name:WittonResource area:99ha

Resource depth: Estimated 3m

Location

OS sheet reference: SO 86 SE

National grid ref: 389432, 262311



Resource description:

Resource description: 4th terrace (Kidderminster Station) sand and gravel. The BGS memoirs record that the deposit varies in grade

from gravel to sand and its thickness is believed to range from 1-5m.

Estimated resource depth based on midpoint of BGS range: 3m

Assessment of resource for the second consultation on MLP (Autumn 2013)

Commentary: A medium-sized resource area overlain by the settlement of Droitwich.

Crude estimate of Area: 99ha x average depth: 3m ÷ 2 **resource:** Estimated resource volume: 1,485,000m³

Estimated resource tonnage (at 2 t/m³): 2,970,000 tonnes

Conclusion: Compromised by development.

Assessment of resource for the Third Stage consultation on MLP (Spring 2015)

Revised estimate of Area: 99ha x average depth: $3m \div 2$ **Estimated resource volume:** 1,485,000m³

Estimated resource tonnage (at 1.65 t/m³): 2,450,250 tonnes

Conclusion: Compromised by development.

Assessment of resource for the Fourth Stage consultation on MLP (August 2018)

Not reassessed due to resource not being classified as Key or Significant in the Third Stage Consultation

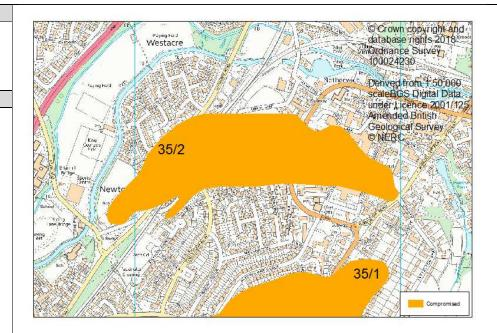
Overview

Resource number: 35/2
Resource name: Newtown
Resource area: 24ha
Resource depth: Not known

Location

OS sheet reference: SO 86 SE

National grid ref: 389425, 263251



Resource description:

Resource description: 3rd terrace (Holt Heath) sand and gravel. No information on thicknesses available.

Assessment of resource for the second consultation on MLP (Autumn 2013)

Commentary: A small resource area overlain by the settlement of Droitwich.

Crude estimate of

Depth not known

resource:

Conclusion: Compromised by development.

Assessment of resource for the Third Stage consultation on MLP (Spring 2015)

Revised estimate of

No change to the assessment.

resource:

Conclusion: Compromised by development.

Assessment of resource for the Fourth Stage consultation on MLP (August 2018)

Not reassessed due to resource not being classified as Key or Significant in the Third Stage Consultation