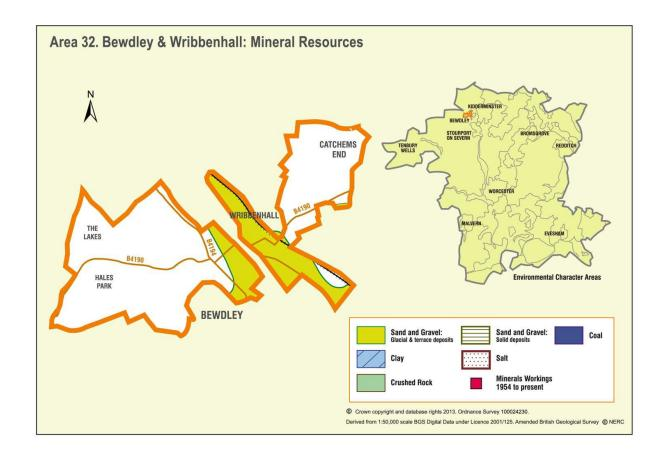
Appendix 32: Analysis of aggregate resources in Area 32: Bewdley and Wribbenhall



ECA Summary for the Fourth Stage consultation on MLP (Winter 2018):

Sand and gravel

There are 3 resource areas identified for sand and gravel in Bewdley and Wribbenhall Area:

Not significant: 1Compromised: 2

Crushed rock

There are no resource areas identified in Bewdley and Wribbenhall Area for crushed rock.

Non-aggregates

BGS data indicates that there are no non-aggregate mineral deposits in Bewdley and Wribbenhall ECA.

Overview of resource assessment for ECA 32

Sand and gravel resource areas:

Resource	Second Stage Consultation		Third Stage Consultation		Fourth Stage Consultation		
number*	Original estimated resource tonnage (2 tonnes/m³)		Revised estimate of resource tonnage (1.65 tonnes/m³)	•	New resource number (where resource has been split)	Revised estimate of resource tonnage (1.65 tonnes/m³)	Result
32/1	Depth unknown	Compromised	Depth unknown	Compromised			
32/2	Depth unknown	Compromised	Depth unknown	Compromised	Not reassessed		
32/3	Depth unknown	Not significant	Depth unknown	Not significant			

Overview Resource number:

32/1

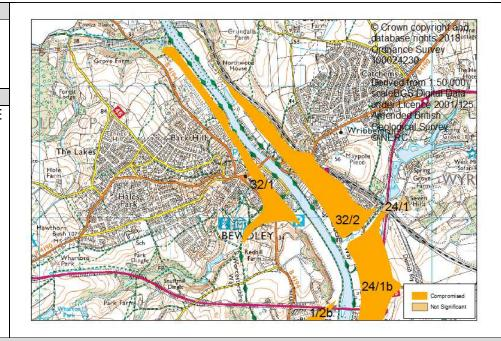
Bewdley west bank Resource name:

Resource area: 15 ha Resource depth: Not known.

Location

SO 77 NE, SO 77 SE OS sheet reference:

National grid ref: 378547, 275446



Resource description:

A 1st terrace (Powerhouse) sand and gravel deposit. There is no information on thicknesses in the BGS Resource description:

memoirs.

Assessment of resource for the second consultation on MLP (Autumn 2013)

A small resource area overlain by the settlement of Bewdley, with only a small area less than 200m wide Commentary:

remaining at the northern end.

Crude estimate of

Depth not known.

resource:

Compromised by development. Conclusion:

Assessment of resource for the Third Stage consultation on MLP (Spring 2015)

Revised estimate of

No change to the assessment.

resource:

Compromised by development. Conclusion:

Assessment of resource for the Fourth Stage consultation on MLP (August 2018)

Not reassessed due to resource not being classified as Key or Significant in the Third Stage Consultation

Overview

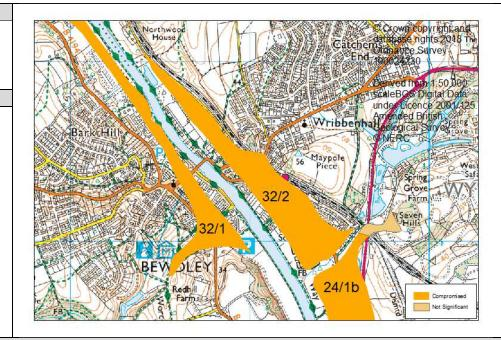
Resource number: 32/2

Resource area: Wribbenhall 22 ha Resource depth: Not known.

Location

OS sheet reference: SO 77 NE, SO 77 SE

National grid ref: 379086, 275314



Resource description:

Resource 1st terrace (Powerhouse) sand and gravel. There is no information on thicknesses in the BGS memoirs.

description:

Assessment of resource for the second consultation on MLP (Autumn 2013)

Commentary: A small resource area overlain by the settlements of Bewdley and Wribbenhall.

Crude estimate of Depth not known.

resource:

Conclusion: Compromised by development.

Assessment of resource for the Third Stage consultation on MLP (Spring 2015)

Revised estimate of No change to the assessment.

resource:

Conclusion: Compromised by development.

Assessment of resource for the Fourth Stage consultation on MLP (August 2018)

Not reassessed due to resource not being classified as Key or Significant in the Third Stage Consultation

Overview

Resource number: 32/3

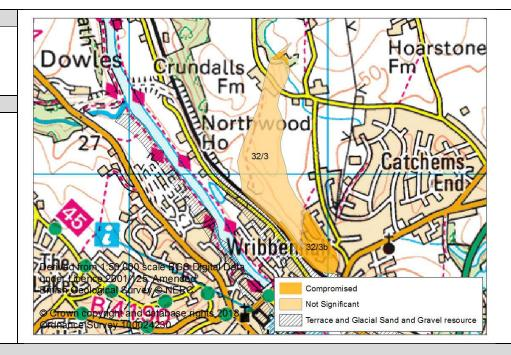
Resource name: Bewdley East Bank

Resource area: 19ha
Resource depth: Not known

Location

OS sheet reference: SO 77 NE

National grid ref: 378758, 276000



Resource description:

Resource description: Kidderminster formation solid sand. Kidderminster formation overlying lower mottled sandstone (Wildmoor

formation). The base of the Kidderminster formation is exposed in the lane at Crundalls Farm and along the railway cutting. Southwards from the farm the formation continues as a ridge extending nearly to the main road

at Wribbenhall. No information on depth is given in the BGS memoirs.

Assessment of resource for the second consultation on MLP (Autumn 2013)

Commentary: A small resource area with some built development on the periphery.

Crude estimate of

resource:

Depth not known

Conclusion: Not significant: Small deposit with no information to estimate the resource in this area.

Not for consideration in defining areas of search.

Assessment of resource for the Third Stage consultation on MLP (Spring 2015)

Revised estimate of No change to the assessment.

resource:

Conclusion: Not significant.

Assessment of resource for the Fourth Stage consultation on MLP (August 2018)

Not reassessed due to resource not being classified as Key or Significant in the Third Stage Consultation