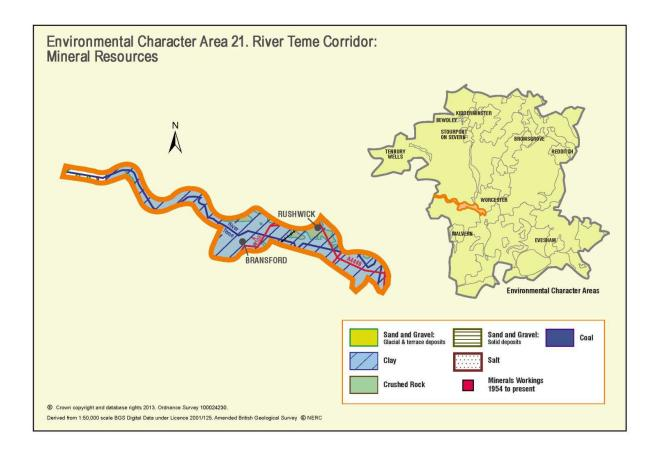
Appendix 21: Analysis of aggregate resources in ECA 21: River Teme Corridor



ECA Summary for the Fourth Stage consultation on MLP (Winter 2018):

Sand and gravel

There are six resource areas identified for sand and gravel in River Teme Corridor ECA:

- Significant: 2
- Compromised: 4

Crushed rock

There are no resource areas identified in River Teme ECA for crushed rock.

Non-aggregates

BGS data indicates that there are deposits of clay in this ECA.

Overview of resource assessment for ECA 21

Sand and gravel resource areas:

Resource	Resource Second Stage Con		ion Third Stage Consultation		Fourth Stage Consultation		
number*	Original estimated resource tonnage (2 tonnes/m³)	Significance	Revised estimate of resource tonnage (1.65 tonnes/m³)	Significance	New resource number (where resource has been split)	Revised estimate of resource tonnage (1.65 tonnes/m³)	Result
21/1	750.000	Significant	618.750	Significant	21/1	618,750	Significant
2 17 1	100,000	Olgrinioant	0.10,7.00	Organicant	21/1b		Compromised
21/1 a	450,000	Compromised	371,250	Compromised	Not reassessed		
21/1 b	270,000	Compromised	222,750	Compromised			
21/2	930.000	Significant	767,250	Significant	21/2	766,177	Significant
21/2	930,000	Significant	101,230		21/2b		Compromised

Overview
Resource number: 21/1
Resource name: Rushwick

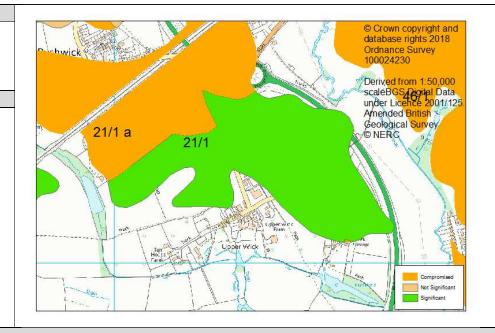
Resource area: 30ha

Resource depth: Estimated 2.5m

Location

OS sheet reference: SO 85 SW

National grid ref: 382339, 253499



Resource description:

Resource description: 3rd terrace (Holt Heath) sand and gravel. West of the Laughern Brook, the terraces thin to between 2m and

3m. The composition of the terrace varies, in many instances very rapidly, from sand to gravel.

(Estimated resource depth based on median average of 2.5m)

Assessment of resource for the second consultation on MLP (Autumn 2013)

Commentary: A small deposit with dispersed development. The deposit extends under the village of Rushwick. This is

considered separately as resource areas 21/1a and 21/1b.

Crude estimate of Area: 30 ha x average depth: 2.5 m / 2

resource: Estimated resource volume: 375,000 m³

Estimated resource tonnage (at 2 t/m³): 750,000 tonnes

Conclusion: Significant.

Consider in defining areas of search.

Assessment of resource for the Third Stage consultation on MLP (Spring 2015)

Revised estimate of Area: 30 ha x average depth: 2.5 m / 2 resource: Estimated resource volume: 375,000 m³

Estimated resource tonnage (at 1.65 t/m³): 618,750 tonnes

Conclusion: Significant.

Assessment of resource for the Fourth Stage consultation on MLP (August 2018)

This resource area has been split into areas 21/1 and 21/1b.

L	The recease area has been with the areas 2171 and 217151			
	Resource area 21/1	Resource area 21/1b		
ĺ	Resource area: 30 ha	Commentary: Screened out due to the following appendix A criterion:		

Resource depth:	Estimated 2.5m		- Settlement boundary
Revised estimate	Area: 30 ha x average depth: 2.5m ÷ 2		
of resource:	Estimated resource volume: 375,000m ³		
	Estimated resource tonnage (at 1.65		
	t/m³): 618,750 tonnes		
Conclusion:	Significant resource	Conclusion:	Compromised

Overview

Resource number: 21/1 a

Resource name: Rushwick a)

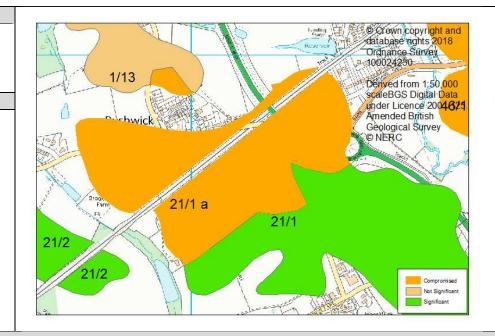
Resource area: 18ha

Resource depth: Estimated 2.5m

Location

OS sheet reference: SO 85 SW

National grid ref: 382566, 253366



Resource description:

Resource description: 3rd terrace (Holt Heath) sand and gravel. West of the Laughern Brook, the terraces thin to between 2m and

3m. The composition of the terrace varies, in many instances very rapidly, from sand to gravel.

(Estimated resource depth based on median average of 2.5m)

Assessment of resource for the second consultation on MLP (Autumn 2013)

Commentary: A small deposit compromised by the village of Rushwick. The deposit extends to the south-east (21/1) and

north-west (21/1b), these resource areas are assessed separately.

Crude estimate of Area: 18 ha x average depth: 2.5 m / 2

resource: Estimated resource volume: 225,000 m³

Estimated resource tonnage (at 2 t/m³): 450,000 tonnes

Conclusion: Compromised by development.

Assessment of resource for the Third Stage consultation on MLP (Spring 2015)

Revised estimate of Area: 18 ha x average depth: 2.5 m / 2

resource: Estimated resource volume: 225,000 m³

Estimated resource tonnage (at 1.65 t/m³): 371,250 tonnes

Conclusion: Compromised by development.

Assessment of resource for the Fourth Stage consultation on MLP (August 2018)

Not reassessed due to resource not being classified as Key or Significant in the Third Stage Consultation

Overview Resource number:

21/1 b

Resource name:

Rushwick b)

Resource area:

11ha

Resource depth:

Estimated 2.5m

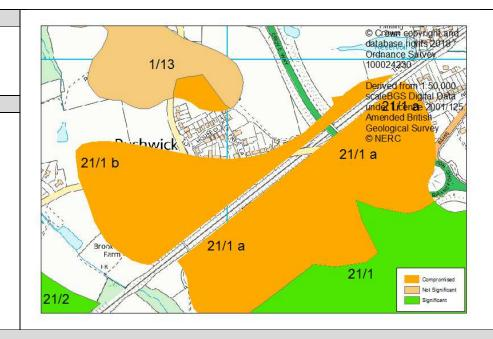
Location

OS sheet reference:

SO 85 SW

National grid ref:

382566, 253366



Resource description:

3rd terrace (Holt Heath) sand and gravel. West of the Laughern Brook, the terraces thin to between 2m and Resource description:

3m. The composition of the terrace varies, in many instances very rapidly, from sand to gravel.

(Estimated resource depth based on median average of 2.5m)

Assessment of resource for the second consultation on MLP (Autumn 2013)

A small deposit compromised by the village of Rushwick. The deposit extends to the south under the village of Commentary:

Rushwick (resource area 21/1a) and to the south east of the village (resource area 21/1).

Crude estimate of

resource:

Area: 11 ha x average depth: 2.5 m / 2 Estimated resource volume: 137,500 m³

Estimated resource tonnage (at 2 t/m³): 270,000 tonnes

Conclusion: Compromised by development.

Assessment of resource for the Third Stage consultation on MLP (Spring 2015)

Revised estimate of

Area: 11 ha x average depth: 2.5 m / 2

Estimated resource volume: 137.500 m³ resource:

Estimated resource tonnage (at 1.65 t/m³): 222,750 tonnes

Conclusion: Compromised by development.

Assessment of resource for the Fourth Stage consultation on MLP (August 2018)

Not reassessed due to resource not being classified as Key or Significant in the Third Stage Consultation

Overview

21/2 Resource number:

Resource name: Broadmore Green

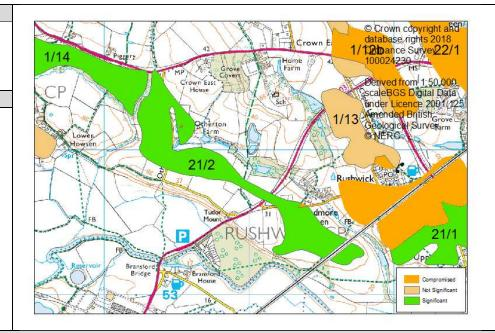
Resource area: 37 ha

Resource depth: Estimated 2.5m

Location

SO 85 SW OS sheet reference:

National grid ref: 380853, 253828



Resource description:

3rd terrace (Holt Heath) sand and gravel. West of the Laughern Brook, the terraces thin to between 2m and Resource description:

3m. The composition of the terrace varies, in many instances very rapidly, from sand to gravel.

(Estimated resource depth based on median average of 2.5m)

Assessment of resource for the second consultation on MLP (Autumn 2013)

A small deposit with dispersed development and intersected by roads and a railway line. Commentary:

Area: 37 ha x average depth: 2.5 m / 2 Crude estimate of Estimated resource volume: 462,500 m³ resource:

Estimated resource tonnage (at 2 t/m³): 930,000 tonnes

Conclusion: Significant.

Consider in defining areas of search.

Assessment of resource for the Third Stage consultation on MLP (Spring 2015)

Revised estimate of Area: 37 ha x average depth: 2.5 m / 2 Estimated resource volume: 462,500 m³ resource:

Estimated resource tonnage (at 1.65 t/m³): 763,125 tonnes

Conclusion: Significant.

Assessment of resource for the Fourth Stage consultation on MLP (August 2018)

This resource area has been split into areas 21/2 and 21/20.				
	Resource area 21/2	Resource area 21/2b		
Resource area:	37 ha	Commentary:	Screened out due to the following appendix A criterion:	

Resource depth:	Estimated 2.5m		- Listed Buildings
Revised estimate	Area: 37 ha x average depth: 2.5 m / 2		- Settlement boundary
of resource:	Estimated resource volume: 462,500 m ³		
	Estimated resource tonnage (at 1.65		
	t/m³): 763,125 tonnes		
Conclusion:	Key resource	Conclusion:	Compromised